



# **Appendix A** Development Summary

Dev site >= 30 units to be individually modelled

Dov site <30 units not individually modelled but trip gen 'spread' across major settlement area

RLA site <30 units considered part of background growth (TEMPRO)

H6	725	
HB	300	
H9	245	
H10	480	
H11	350	
H12	1988	
H5/E5	790	
н7	651	

March   Marc				le e			
MONTH			Junction Of Pound LaneOokonne RoadBowers GiffordBasildonEssex 302 Noak Hill RoadLaindonBasildonEssexSS15 4DE				1 3 1112
March   Marc	wn Centre	LAINDON TC	Open State Community Unit and any page of a 2021 personal Count Burntand	Basildon	Town Centre	0.66	157
March   Marc	f Build		Land adjacent to 26 The Mount, Billericay	Billericay	HELAA	0.63	15
March   Marc	f Build	\$\$0387	Land south of 115 Laindon Road, Billericay	Billericay	HELAA	0.77	20
Section of the control of the contro	7	\$\$0580	65 Potash Road, Billericay CM11 1DL	Billericay	HELAA	3.16	74
March   Marc			Land East of Tye Common Road and west of Wiggins Lane, Little Burstead (Salmons Farm/Richdan Farm)	Billericay Billericay			33 579
March   Marc		\$80388	Land south of London Road	Billericay Billericay	HELAA HELAA		37 48
	8			Billericay Billericay	HELAA	0.2	114 3
March   Marc		\$\$0555 \$\$0161	Land west of Mountnessing Road, north of London Road and south of the Railway line	Billericay	HELAA	18.03	87 543
March   Marc	0	\$\$0669	Langhams, Kennel Lane, east of the A176, Billericay (Inclusive of Langhams Kennel Lane	Billericay	HELAA	0.22	524 6
March   Marc		\$\$0012	Land north of Kennel Lane, east of A176  Land east of Greens Farm Lane, west of Outwood Common Road, north of Outwood Farm Road	Billericay	HELAA	9	206 255
March   Marc		\$\$0198	Thatched Cottage and land to the rear of Thatched Cottage, Southend Road	Billericay	HELAA	2.56	25 68
Text		Plotland	Green Lane, Little Burstead	Billericay	Plotland	4.5	125 4
100   100	za,pac	Plotland	Crays Hill Infill Area	Crays Hill	Plotland	0.00	23
March   Control   Contro		SS0223	Land south of Ramsden Park Road	Ramsden Bellhouse	HELAA	1.88	7
March   Marc	3	\$\$0222	Land adjacent to Sliverwood Lodge, Orchard Avenue, Ramsden Bell House	Ramsden Bellhouse	HELAA	0.11	1 2
March   Marc		SS0634	Land at Church Road, south of Loma Doone, Ramsden Bellhouse, Billericay	Ramsden Bellhouse	HELAA	0.79	6
The color of the			Land at Ramsden Park Farm			0.57	3 12
March   Marc		SS0662	Land north of Southend Road, Crays Hill	Crays Hill	HELAA	2.23	12 16
Section		\$\$0320	Land opposite South Lodge, Approach Road, Crays Hill	Crays Hill Crays Hill	HELAA	0.22	10
1985	1	SS0605	Land east of South Lodge, Approach Road, Crays Hill Land east of Corner Road	Crays Hill	HELAA	0.36	7
Section		SS0192	Land rear of, and including, Ravenscroft and Saremma, Gardiners Lane North, Crays Hill	Crays Hill	HELAA	0.97	3 4
March   Marc		\$50608	Land north of London Road (east of Hughendon)	Crays Hill	HELAA		5 8
March   Marc		BAS/0236/17	14 Bromfelde Road, Crays Hill, Billericay	Billericay	RLA		1
March   Marc	plication	BAS/0224/12	1 Chapel Street, Billericay.	Billericay	ŘLA		2 3 2
March   Marc	plication	BAS/0640/11	Land at Uplands, Chantry Way, Billericay, CM11 2AP	Billericay	RLA		4
1985   1985	plication	BAS/1087/11	Chestnuts Service Garage Crays Hill, Billericay Elizabeth Cottages, 4 High Street, Billericay.	Billericay Billericay	RLA		3
	plication	BAS/0080/15	208 High Street Billenicay 428 Outwood Common Road	Billericay Billericay	RLA RLA		1
March   Marc	plication plication	BAS/0704/12 BAS/0014/13	Walman Huse, St Ediths Court, Billericay 62 Chestruit Avenue, Billericay	Billericay Billericay	RLA RLA		20
March   Marc	plication plication	BAS/0680/14 BAS/0708/14	16 Hillside Road, Billericay 112 Norsey Road, Billericay	Billericay Billericay	RLA RLA		3 1
March   Marc	plication	BAS/0111/14	Land at Britannia Close, Billericay 17 Potash Road, Billericay	Billericay Billericay	RLA		6
Medical   Medi	plication	BAS/1225/13	103 Norsey Road, Billenicay Link House, 1st & 2nd Floor, 56-70 High Street Billenicay	Billericay Billericay	ŘLA		1 10
March   Marc	plication	BAS/0224/14	Unit 1 King George's Court, High Street, Billericay Rear of 195 & 197 Mountnessing Road, Billericay	Billericay	RLA		3
March   Marc	plication	BAS/0300/14	27 Tylers Avenue, Billericay	Billericay	RLA		1
March   Marc	plication	BAS/0223/14	The Anchorage, Buckwyns Chase, Billericay	Billericay	RLA		1
### March 1997   March 2007   M	plication	BAS/0750/15	Adj 1 Falrview, Billericay	Billericay	RLA		1
March   Marc	plication	BAS/0702/98	47 Laindon Road	Billericay	RLA		1
March   Marc	plication	BAS/0456/15	120 Grange Road, Billericay	Billericay	RLA		1 6
March   Marc	plication	RAS/0611/14	69 Church Street, Billericay	Billericay	RLA		1
Processor   Company   Co		BAS/0582/15	58 Laindon Road, Billericay	Billericay			5
Section			181 Noak Hill Road, Billericay Gobians Farm, 120 Church Street, Billericay	Billericary Billericary			1 3
March   Marc	plication	BAS/1260/13	film Cottage, Laindon Common Road, Little Burstead Willows Barn, Clock House Road, Little Burstead	Billericay			1
March   Marc	plication	BAS/0106/13	All Saints Church & Community Centre, Crays Hill, Billiericay	Crays Hill	RLA		1 2
March   Marc	plication	BAS/1059/15	273 Perry StreetBillericayEssexCM12 0CP	Billericary	RLA		1
March   Marc	plication	BAS/0356/16	Sudburys FarmSudburys Farm RoadLittle BursteadBillericayEssexCM12 9SP	Billericay	RLA		1
Septiment	plication	BAS/0188/15	204 Norsey Road Billericay Essex CM11 1DB	Billericary	ŘLA		1
Page State	plication	BAS/1066/15	14 Chapel Street Billericay Essex CM12 9LU	Billericay	RLA		2
March   Marc	plication	BAS/0005/16	78 High StreetBillericayEssexCM12 98T	Billericay	RLA		5
Page Action   MoDRITURE   Project to tended of the special of 1909   Page Action   P	plication	BAS/0781/15	234 Perry StreetBillericayEssexCM12 0QN	Billericay	RLA		1
Registration   MSTMATES	plication	BAS/0971/15	9 Stock RoadBillericayEssexCM12 OAD	Billericay			4 9
Registron	plication	BAS/1546/16	The Jays13 Norsey View DriveBillericayEssexCM12 OOR	Billericay Billericay			1 2
Experience		BAS/03BB/16	2 The Spinney Billericay Essex CM12 OAU	Billericay			1 13
Age   Description   MAC   Miles   Mi			30 Frithwood LancBillericayEssexCM12 9PJ	Rillericay			1
Registration   SACTION   1   Service Project   Service	plication plication	BAS/0980/15 BAS/1024/15	StrathmoreTye Common RoadBillericay Raybourne Cottage Rectory RoadBillericayEsserCM12 9UA	Billericay Billericay	RLA RLA		1 2
Age   Company   Age   Company   Age   Ag	plication	BAS/1226/16	1 Roman WayBillericayEssex	Billericay	RLA		-15
Expectation   SECTION   The Property of Proceedings of Section	plication	BAS/0134/17	101 Laindon RoadBillericayEssenCM12 9LG	Billericay	RLA		2
Application   MACTINEATE   The Religion Destroy Root of Belleting   The Company of Technology   The Company of T	plication	BAS/1166/16	St Margarets FarmBotney Hill RoadBillericayEssexCM12 9SJ	Billericay	RLA		3
Detail	plication	BAS/1336/14	The Ridings, Dunton Road, Billericay	Billericay	RLA		1
Charter	nsc	SS0166	Land adjacent to Nevendon Rd (A132), east of Sutcliffe Close, to north of Champion Close	Wickford	HELAA	1.23	35 20 19
C	an .	SS0206	Wickford Memorial Park community hall and car park, Rettendon View	Wickford	HELAA	0.22	11
10.00000		\$\$0036	Land at Market Avenue and market Road	Wickford	HELAA	0.1	13
10   10   10   10   10   10   10   10		\$\$0230 \$\$0533	The Paddock, south of Salcott Crescent, east of Cranfield Park Road	Wickford	HELAA	1.17	44 1063
15		\$\$0187 \$\$0053	Land south and north of Barn Hall	Wickford Wickford	HELAA HELAA	11.42 8.46	284 302
	5	\$\$0054 \$\$0164	Land north and east of Station Avenue, Barn Hall The Wildford Education Centre, Alderney Gardens	Wickford Wickford	HELAA HELAA	5.24 1.59	184 54
\$2007   Controllant Read and approximated by the nare   \$0.000		\$\$0202	No 53 Castledon Road and Land from rear of No 53 to rear of No 81 Castledon Road	Wickford	HELAA	2.32	60 66
\$50.07	6	SS0578	81 Castledon Road	Wickford	HELAA	0.38	149
S0078		SS0437	Land at Junction of Meadow Way and Hovefield Avenue, Basildon	Basildon/Wickford	HELAA	0.93	12 40
SSSME			Auckland, Hovefields Avenue, Wickford	Basildon/Wickford	HELAA	0.39	25 15 80
S0045   National Notes   National Drive Wisherd   Statistica   Stati			Lynview and Land West of Lyndale, Hovefields Drive, Wickford	Basildon/Wickford	HELAA	0.55	80 25 30
		\$\$0345	Hawthorns, Hovefields Drive, Wickford	Basildon/Wickford	HELAA	0.68	30 30 105
\$2027		SS0248	Land at Faircroft, Hovefields Drive, Wickford	Basildon/Wickford	HELAA	0.6	25 10
Packaged   Section   Sec		SS0247	Land adjacent to Honiley, Honiley Avenue, Wickford Land off Honiley Avenue, Wickford	Basildon/Wickford Basildon/Wickford	HELAA HELAA	0.44	20 95
Parlamed	čland čland		Newhouse Farm Infill Area	Wickford Wickford	Plotland Plotland		22 7
			Fairmead	Wickford	Plotland		15 3
Registrion	plication	BAS/0665/13	61 Station Avenue, Wickford, Essex	Wickford	RLA		7
	plication plication	BAS/1310/11	Play Area, Wethersfield Way, Shotgate, Wickford 29 Victoria Avenue, Wickford, Essex	Wickford	RLA		2
	plication	BAS/0338/12	14-16 The Broadway, Wickford.	Wickford	RLA		6
	plication	BAS/0978/14	Bubbles Station Road Wickford	Wickford	RLA		1
	plication	BAS/1084/11	Site to the rear of 1 Compton Terrace Wickford, SS11 8QE	Wickford	RLA		1
Application         BAST/92/14         18 W.C.D the Wickford         R.A.           Application         BAST/94/12         and College, brown Hill Bast, Wicford         Michtord         R.A.           Application         BAST/92/13         7 Rims Close, suckford         Michtord         R.A.           Application         BAST/92/13         3 And Application         Michtord         R.A.           Application         BAST/92/13         4 London Radeway         Michtord         R.A.           Application         BAST/92/13         4 London Radeway         Michtord         R.A.	plication	BAS/0244/06	Madley Lodge, 304 London Road, Wickford	Wickford	RLA		54 8 1
Application         ABCRIGATION         P. Nov. Close, wild from Guster, Wickford         Mickford         R.A.           Application         ABCRIGATION         and adjunct 1 First Guster, Wickford         Wickford         R.A.           Application         ABCRIGATION         Wickford         R.A.	plication	BAS/0734/14	18 Wick Drive, Wickford	Wickford	RLA		1 8
Application 8AS/0493/13 64 London Road, Wickford RLA Wickford	plication	BAS/0782/13	7 Alma Close, wickford	Wickford	RLA		1 1
	plication	BAS/0864/13 BAS/0876/14	64 London Road, Wickford	Wickford	RLA		8

Billericay

Wickford

H17	255	
H18	2014	
H19	212	
H20a&b	280	
H21	193	
H22a,b&c	33	
H23	39	
H24	81	

H13	1107
H14	284
H15	540
H16	299
Howfields& Horley	500

Application	BAS/0004/07	Land south of Southend Road, Wickford	Wickford	RLA		50
Application	BAS/0387/14	Bakers Court, Hodgson Way, Wickford	Wickford	RLA		2
Application	BAS/0481/10	Land north of Station Avenue, Wickford	Wickford	RLA		7
Application	BAS/0791/15	Land adjacent to No. 41 Alicia Avenue, Wickford	Wickford	RLA		1
Application	BAS/0654/05	1-29 Lower Southend Road, Wickford	Wickford	RLA		121
Application	BAS/0001/06	3-31 Runwell Road, Wickford	Wickford	RLA		84
Application	BAS/0329/13	1 Middle Mead, Wickford	Wickford	RLA		- 1
Application	BAS/0372/13	1 Bruce Grove, Shotgate, wickford	Wickford	RLA		49
Application	BAS/0382/11	Albion Snooker Club, 23-25 The Broadway, Wickford	Wickford	RLA		6
Application	BAS/0524/11	The Old Bank, 2-8 The Broadway, Wickford	Wickford	RLA		10
Application	BAS/1153/13	31-33 The Broadway, Wickford	Wickford	RLA		3
Application	BAS/0727/14	Lyons Butchers, 324 Southend Road, Wickford	Wickford	RLA		-1
Application	BAS/0443/03	North Twinstead	Wickford	RLA		2
Application	BAS/0443/13	Land north of Twinstead Road, Wickford	Wickford	RLA		7
application	BAS/0961/88/O	Phase 111, The Wick, Wickford	Wickford	RLA		145
application	BAS/1473/90/O	The Wick, Phase 2, Meadows	Wickford	RLA		111
Application	BAS/1765/85/B	The Wick, Phase 2, Wickford	Wickford	RLA		20
Application	BAS/1310/15	Riverview London Road/WickfordEssexSS12 0FE	Wickford	RLA		5
application	BAS/1124/16	70 London RoadWiddordEsserSS12 0AN	Wickford	RLA		- 1
Application	BAS/1448/16	65 Elder AvenueWickfordEssexSS12 0LP	Wickford	RLA		1
Application	BAS/1459/16	7 - 8 Willowdale CentreHigh StreetWickfordEssexSS12 0RA	Wickford	RLA		6
Application	BAS/1756/16	Garage BlockMarket AvenueWickfordEssex	Wickford	RLA		5
Application	BAS/1800/16	2 Nevendon RoadWickfordEssexSS12 0QG	Wickford	RLA		1
Application	BAS/0549/15	185 Swan Lane/WickfordEssexSS11 7DJ	Wickford	RLA		1
Application	BAS/0921/15	Broadway House1 - 7 The Broadway Wickford Essex	Wickford	RLA		16
Application	BAS/1098/15	Rettendon Gardens Garages Rettendon GardensWickfordEssexSS11 7ES	Wickford	RLA		3
Application	BAS/0139/16	15 Jersey GardensWickfordEssexSS11 7AG	Wickford	RLA		3
Application	BAS/0348/16	Diamond (Mechanical & Electrical) Engineering Services, Elm Court Southend RoadWickfordEssexSS11 8DU	Wickford	RLA		8
Application	BAS/1234/16	39 Southend RoadWickfordEsses/SS11 8BA	Wickford	RLA		2
Application	BAS/1694/16	8 Fanton WalkShotgateWickfordEssexSS1180T	Wickford	RLA		1
Application	BAS/1320/15	Land West OfRadwinter Avenue WickfordEssex SS12 9SH	Wickford	RLA		24
Application	BAS/0330/16	Great Broomfields Cranfield Park RoadWickfordEssex\$\$12.9EP	Wickford	RLA		1
Application	BAS/0279/16	Land Adjacent 83 Grange AvenueWickfordEssex6S12 0LY	Wickford	RLA		2
Application	BAS/0672/16	15 Castledon RoadWickfordEssexSS12 0EF	Wickford	RLA		- 1
Application	BAS/0554/15	Barn Farm, Cranfield Park Road, Wickford	Wickford	RLA		3
-			Wickford	Town Centre	22.38ha	0
			Wickford	Town Centre	1 )	0
Town Centre	WICK TC	Wickford Town Centre	Wickford	Town Centre		15
			Wickford	Town Centre		0
SB Infill	Borough Wide	Various Sites	Borough Wide	GB Infill		15
Mindfall	Borough Wide	Various Sites	Borough Wide	Windfall		960
						18
	HELAA	12.63	1			
	RLA	327	-	Non-bereit	olds in Basildon -	10
			4			
	Plotland	12.	-		lds in Billericay -	3
	Town Centre	1,28	No	w households in Ram	iden Bellhouse =	
	Windfall	96	ı	New Househol	lds in Crays Hill -	
	GB Infill	15	1	New househo	lds in Wickford -	3

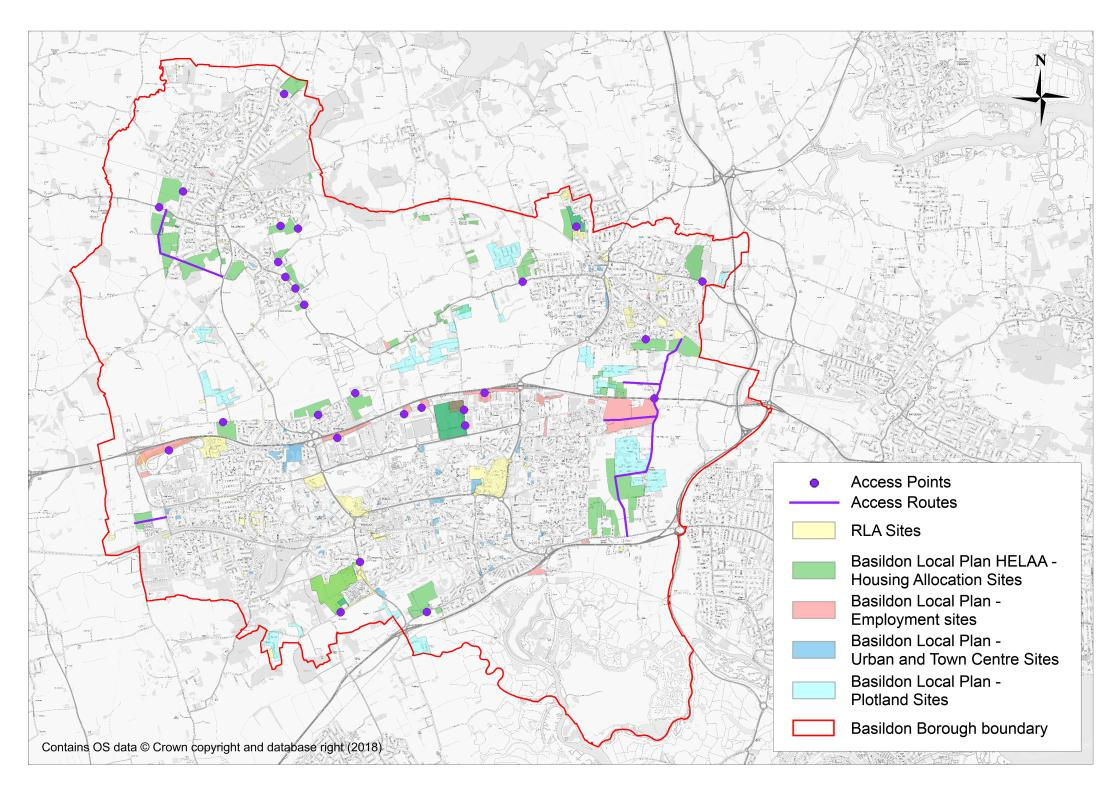
					Employment Land Use Class					
BBC Policy Ref	Site Ref	Site Ref (EDNA)	Address:	Site Type	Office Floorspace m <sup>2</sup>	Light Industry / Industrial Estate Floorspace m²	Warehousing Floorspace m <sup>2</sup>	Retail (Comparison) Floorspace m <sup>2</sup>	Retail (Convenience) Floorspace m <sup>2</sup>	Leisure Floorspace m²
E6		B54a	East Basildon Extension	Potential Employment Sites - Green Belt	31,500	42,128	28,670			
H5/E5		B56	Gardiners Lane (protected under BAS E1)	Key Employment Site	24,750					
E3	V11	B46	Ford Technical	Vacant/Underutilised Land	60,300					
E3	V11	B47	Ford Technical	Vacant/Underutilised Land	6,165					
E3	V11	B48	Ford Technical	Vacant/Underutilised Land	7,290					
E2		B41	Cranes Industrial Estate (Costa)	Vacant/Underutilised Land		11,880				
E2/E4	VE3	B32	Burnt Mills	Vacant/Underutilised Land			2,580			
E2/E4	VE3	B33	Burnt Mills	Vacant/Underutilised Land			2,310			
E2/E4	VE3	B34	Burnt Mills	Vacant/Underutilised Land			750			
E2/E4	VE3	B35	Burnt Mills	Vacant/Underutilised Land			540			
E2/E4	VE3	B36	Burnt Mills	Vacant/Underutilised Land		3,480				
E2/E4	VE3	B37	Burnt Mills	Vacant/Underutilised Land			11,670			
E2/E4	VE6	B42	Festival Business Park	Vacant/Underutilised Land		5,976				
E2/E4	VE6	B43	Festival Business Park	Vacant/Underutilised Land			5,940			
E2		B53a	Terminus Drive Pitsea (protected under BAS E2)	Key Employment Site			4,350			
R2			Basildon Town Centre	Existing Employment Site - Urban Area				30,000	1,000	15,100
E2	VE2	B31	Radford Way	Vacant/Underutilised Land			930			
E2	VE1	B30	Wickford Business Park	Vacant/Underutilised Land			1,110			
R5			Wickford Town Centre	Existing Employment Site - Urban Area				6,300	1,900	650
E7		B26/B51	Bluehouse Farm	Existing Employment Site - Rural Area		1,044	1,305			
E7		B49b	White Bridge Farm	Existing Employment Site - Rural Area			1,020			
E7		B52	Annwood Lodge	Existing Employment Site - Rural Area		4,512				
E9		B50	Sadlers Farm	Existing Employment Site - Rural Area		1,320				
R11			Mayflower Retail Park	Retail				1,500		
R11			Pipps Hill Retail Park	Retail				1,500		
R6			Billericay Town Centre	Retail				500	500	100
R3			Laindon Town Centre	Retail					2,480	100
R4			Pitsea Town Centre (inc. Pitsea Retail Park)	Retail				5,100	1,000	650
H12			East of Basildon (Pitsea / Bowers Gifford)	Retail				7,500	1,000	
H13			Land South of Wickford	Retail				400	320	
H18			South Billericay	Retail				4,119	500	
			West Wickford	Retail				2,842		
				Total Floorspace m <sup>2</sup>	130,005	70,340	61,175	59,761	8,700	16,600

Location	Site Ref.	Address	Requirement	Build Type	Additional Pupils
Billericay	H18	SS0389 Land West of Heath Close.	New 2-3fe* Primary School required on site H21.	New	630
Billericay	n/a	Billericay CM12 0LE.	1fe extension to the Brightside Primary School.	Extension	210
Wickford	H13	SS0533 Larks Wood Park, Wickford.	New 2fe Primary School Required on site H14.	New	420
	n/a	Oakfield Primary, Scott Drive, Wickford SS12 9PW.		Extension	131.25
Wickford	n/a	Runwell Primary, Canewdon Gardens, Wickford, SS11 7BJ.	There is a requirement for a further 2.5fe requirement that would be accommodated through the expansion of existing	Extension	131.25
	n/a	The Grange, Elder Avenue, Wickford, SS12 0LR.	schools in the Wickford area.	Extension	131.25
	n/a	Wickford Junior, Market Road, SS12 0AG.		Extension	131.25
Basildon	H5/E5	SS0536 Land off Gardiners Lane South.	New 3fe Primary School on site H7.	New	630
Basildon	H6	Application reference BAS/1080/12.	New 2fe Primary School to be provided as part of site H8.	New	420
Basildon	H7	London Road, Basildon SS16 4QA.	Extension to provide additional 2fe at existing Vange Primary School & Nursery.	Extension	420
Basildon	H10	n/a	None. The new school is assumed to be no longer required, given it is expected that this demand will now be met through expansion of existing schools in the area or new provision in the Brentwood Borough.	n/a	0
Basildon	H10	SS0130 land south of Wash Road, west of Pipps Hill Road North and east of Eastfield Road, Basildon.	A new 2fe Primary School on H12a.	New	420
Pitsea / Bowers Gifford	H12	SS0210, land east of Tyfields, south of Burnt Mills Road. To be located on the eastern side of this site adjacent to Pound Lane to the east and homestead road to the south.	A new 2fe Primary School on H13.	New	420
Pitsea / Bowers Gifford	H12	Land to the west of SS0210, located adjacent to Tyfields to the West and the Bowers & Pitsea Football Club to the south.	A new 2fe Primary School.	New	420
Billericay	n/a	n/a	None. To push demand back to Basildon where there is a surplus of school places.	n/a	0
Wickford	n/a	The Bromfords School, Grange Avenue, Wickford, SS12 OLZ.	Expansion of Bromfords School for additional 2fe.	Extension	420
Basildon	H12	SS0210, land east of Tyfields, south of Burnt Mills Road. To be located on the northern part of the site in between North Benfleet Plotlands to the east and Tyfields to the west.	New 6fe Secondary School on H13, East Basildon.	New	1260





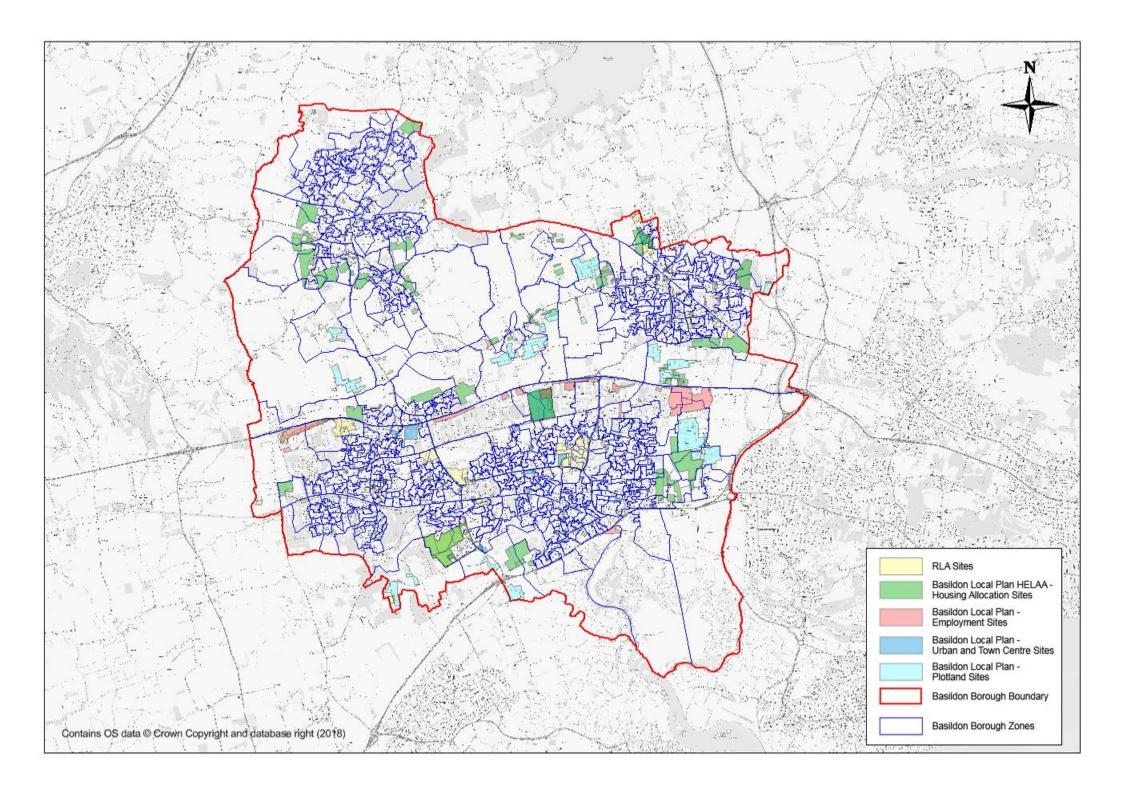
# **Appendix B** Principal Development Access







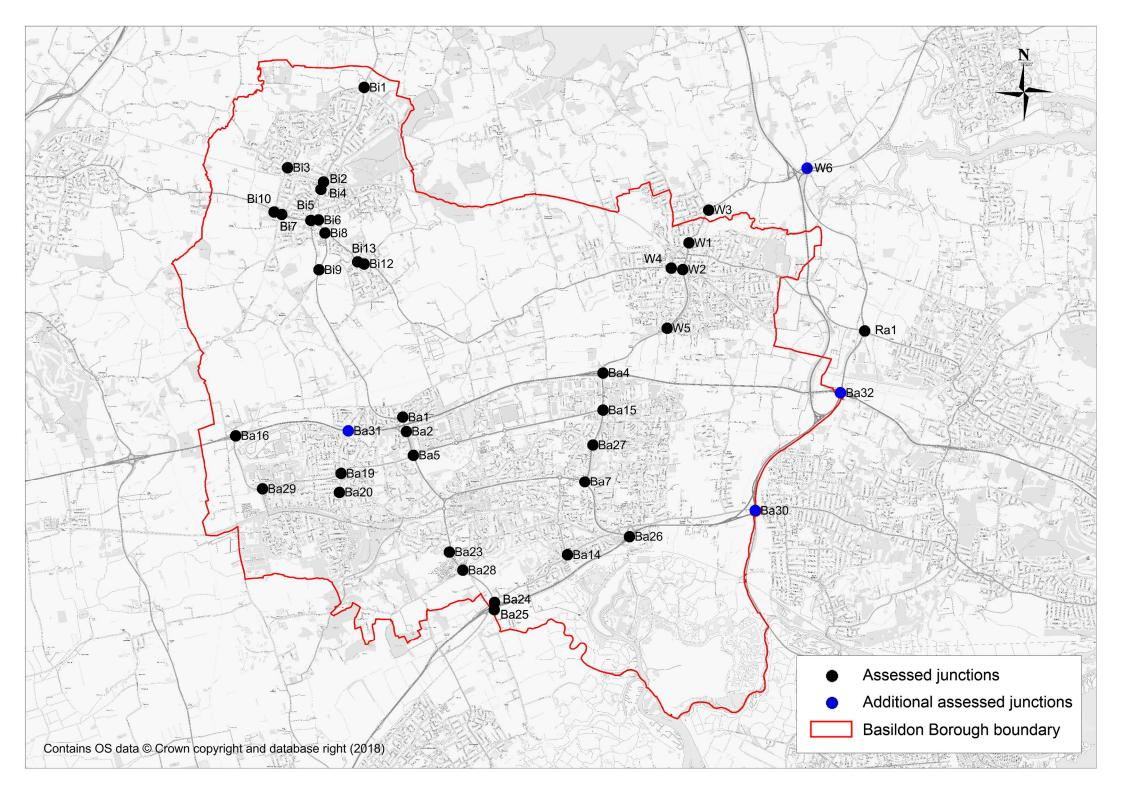
# Appendix C VISUM Zone Map

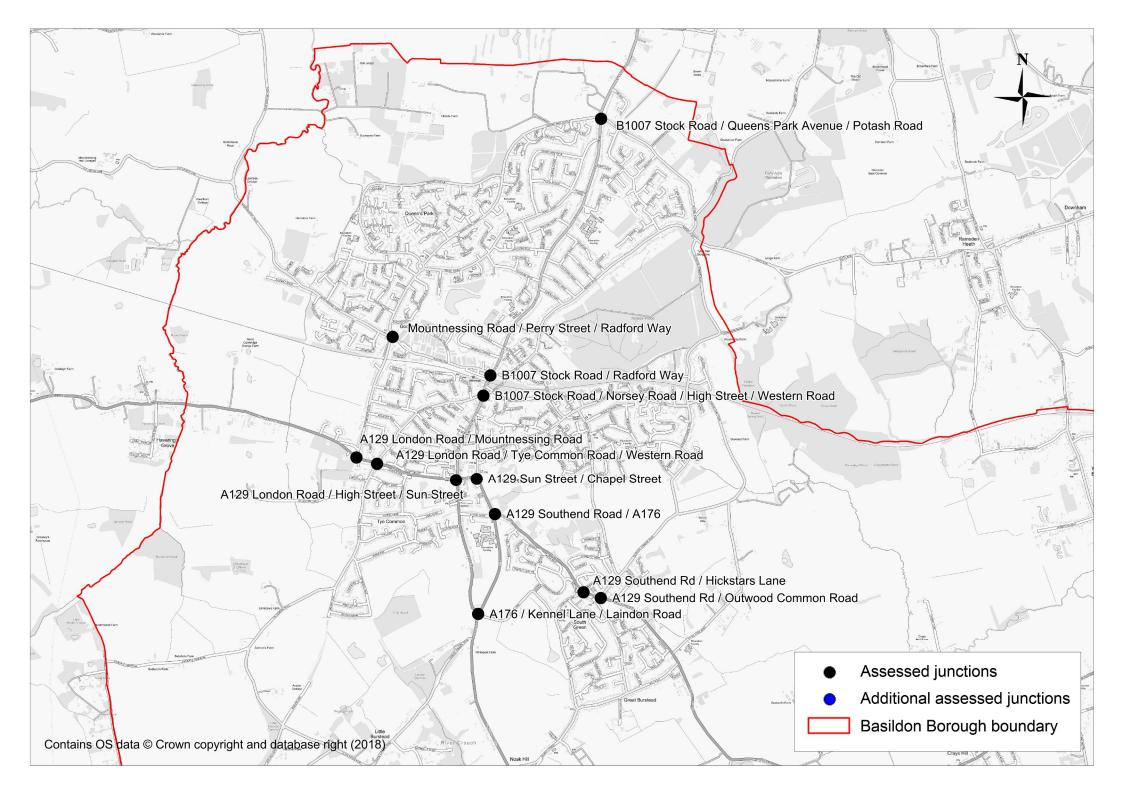


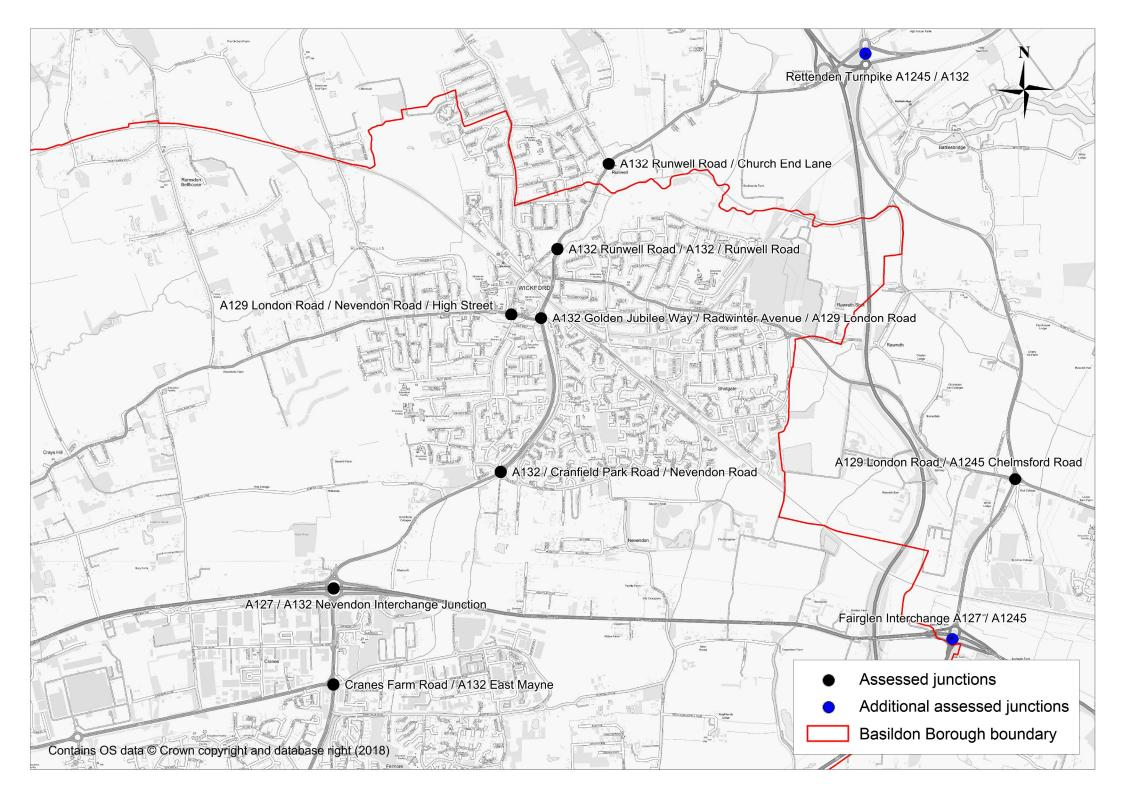


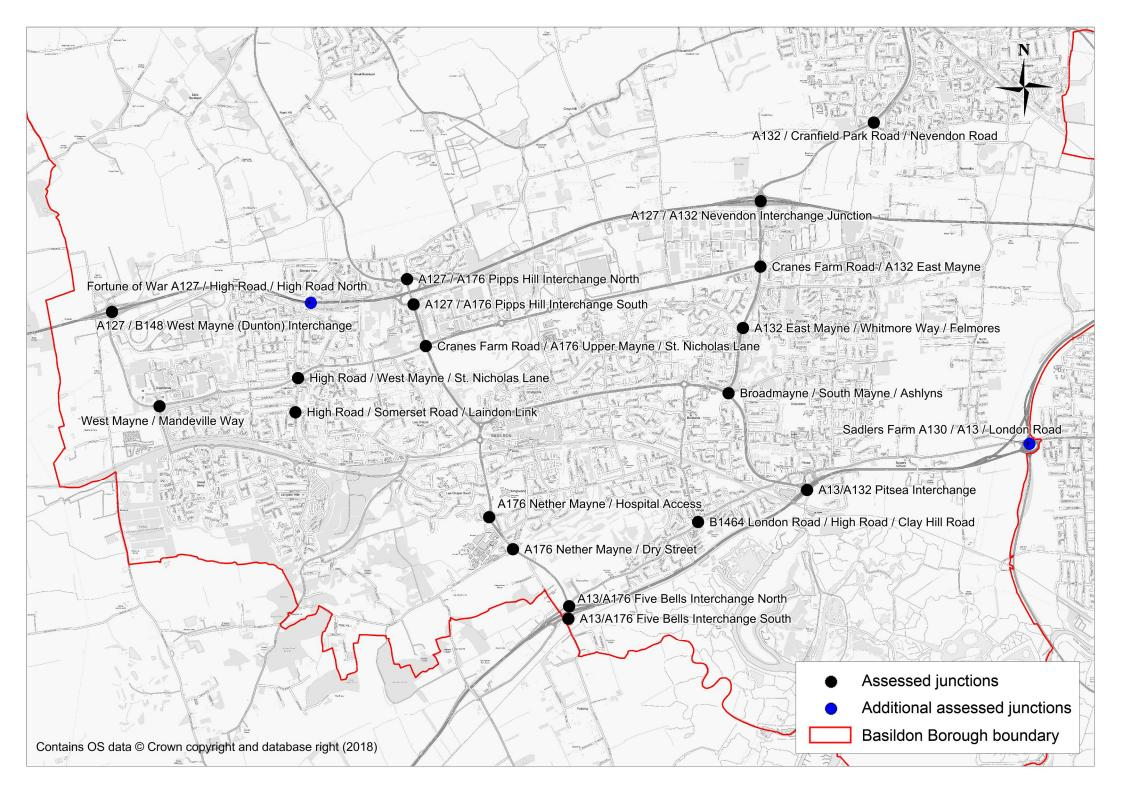


# **Appendix D Modelled Junction Locations**







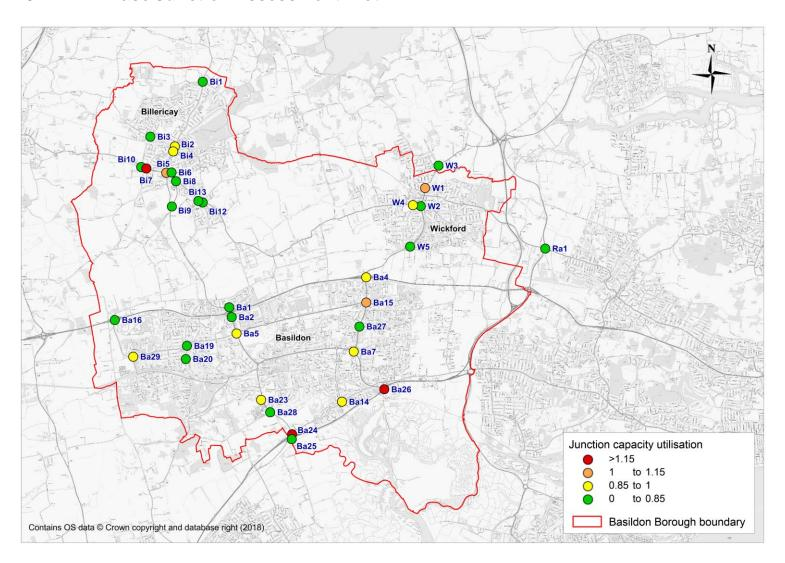




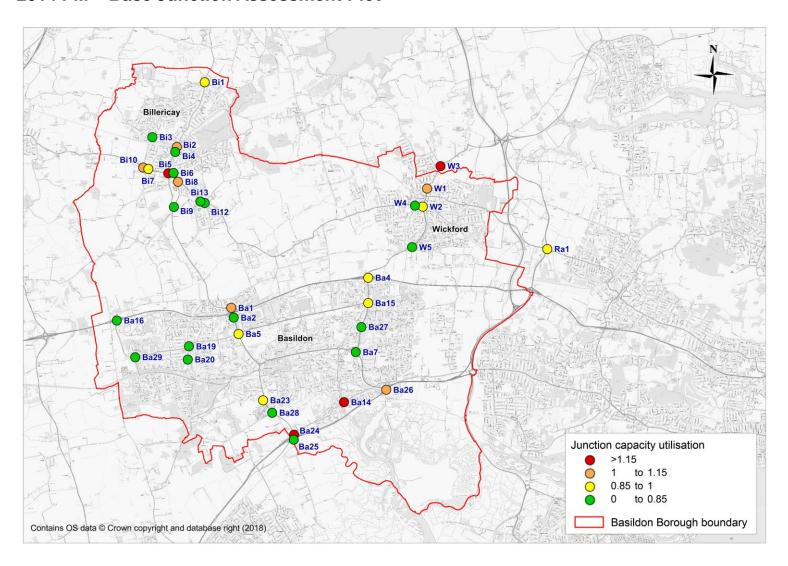


# Appendix E Junction Assessment Plots (No Mitigation)

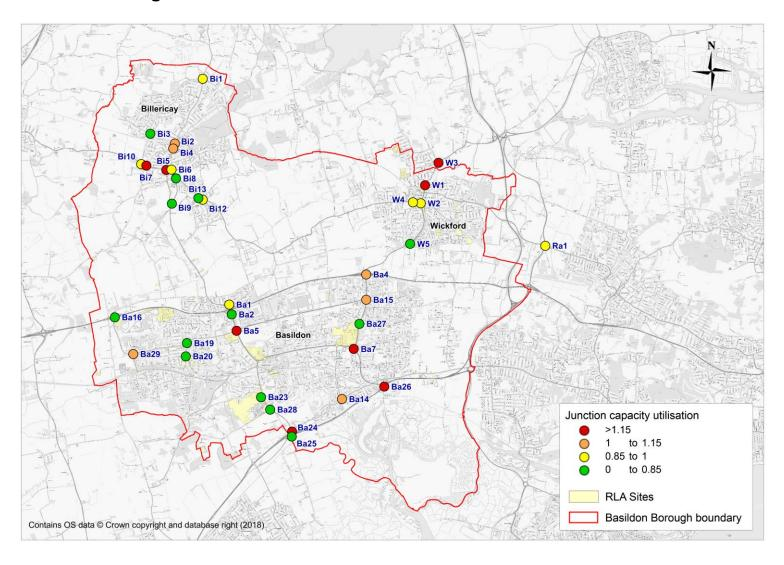
#### 2014 AM - Base Junction Assessment Plot



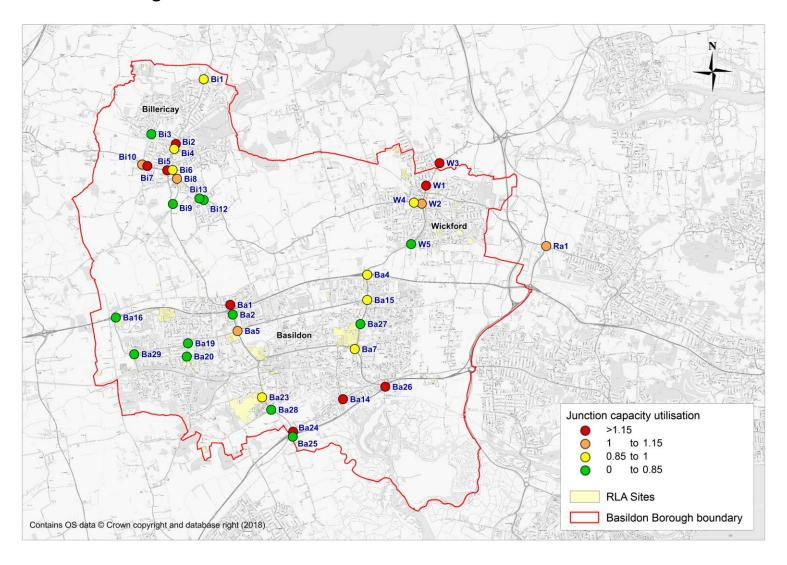
#### 2014 PM - Base Junction Assessment Plot



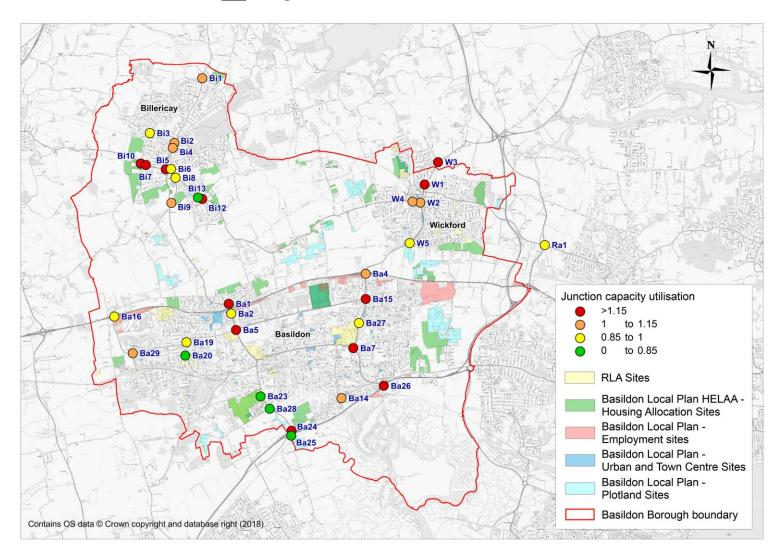
## **2034 AM – Background Growth Junction Assessment Plot**



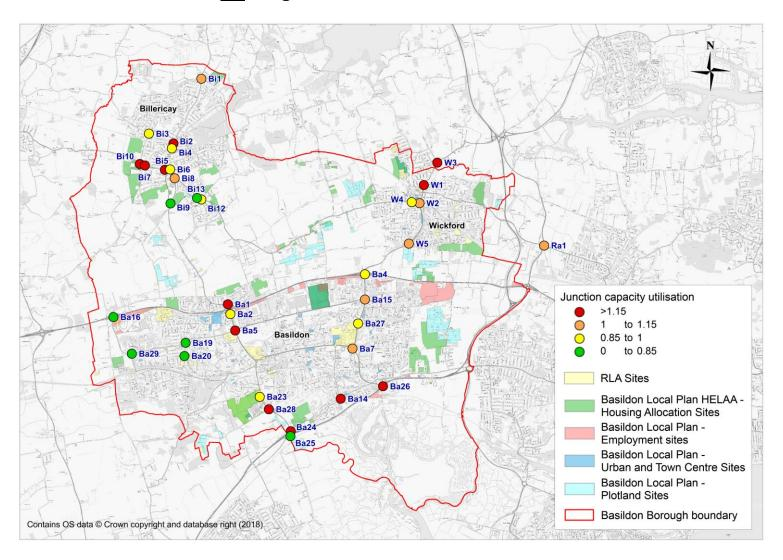
## **2034 PM – Background Growth Junction Assessment Plot**



## 2034 AM – Final Growth No Mitigation Junction Assessment Plot



## 2034 PM – Final Growth No Mitigation Junction Assessment Plot

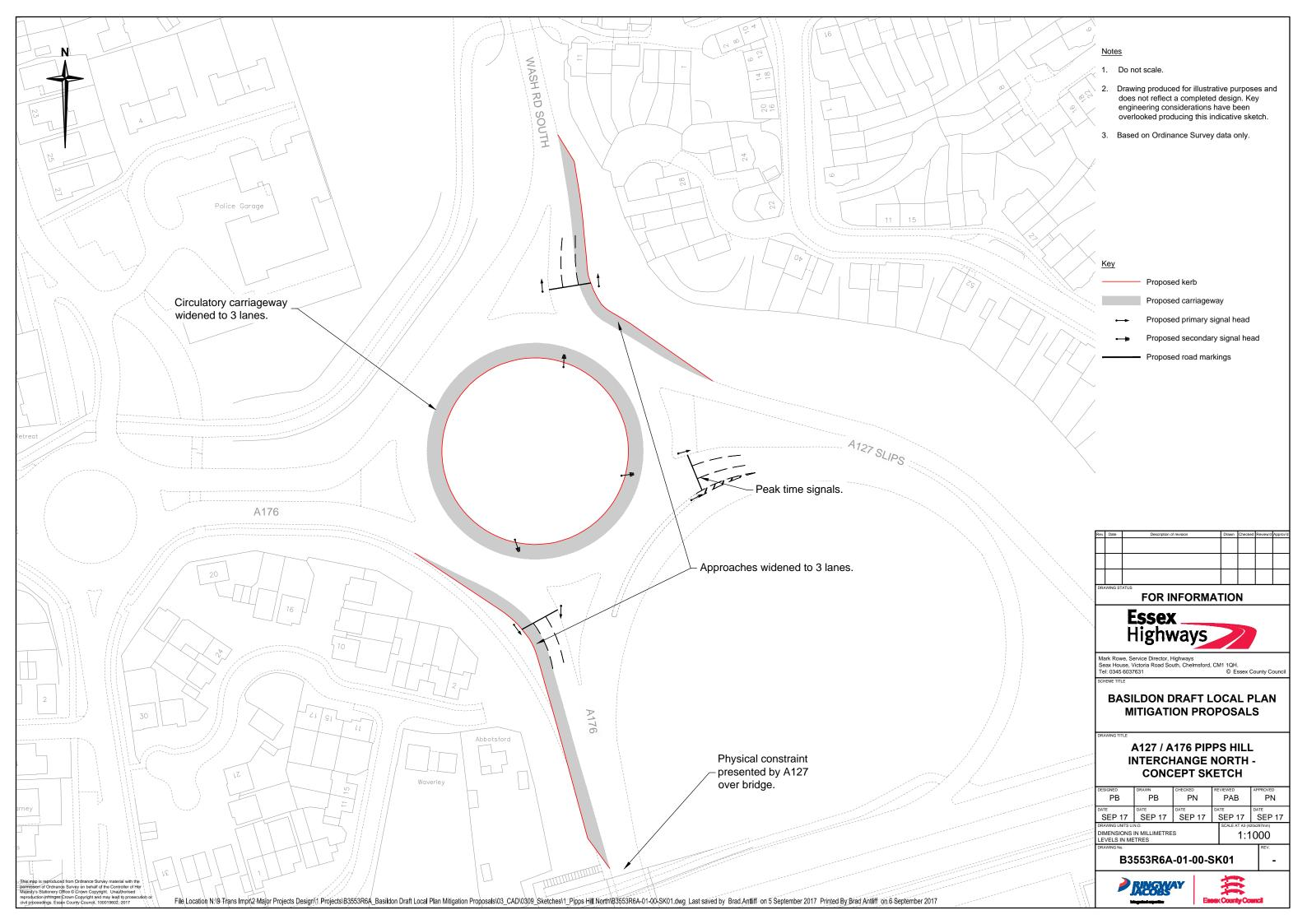


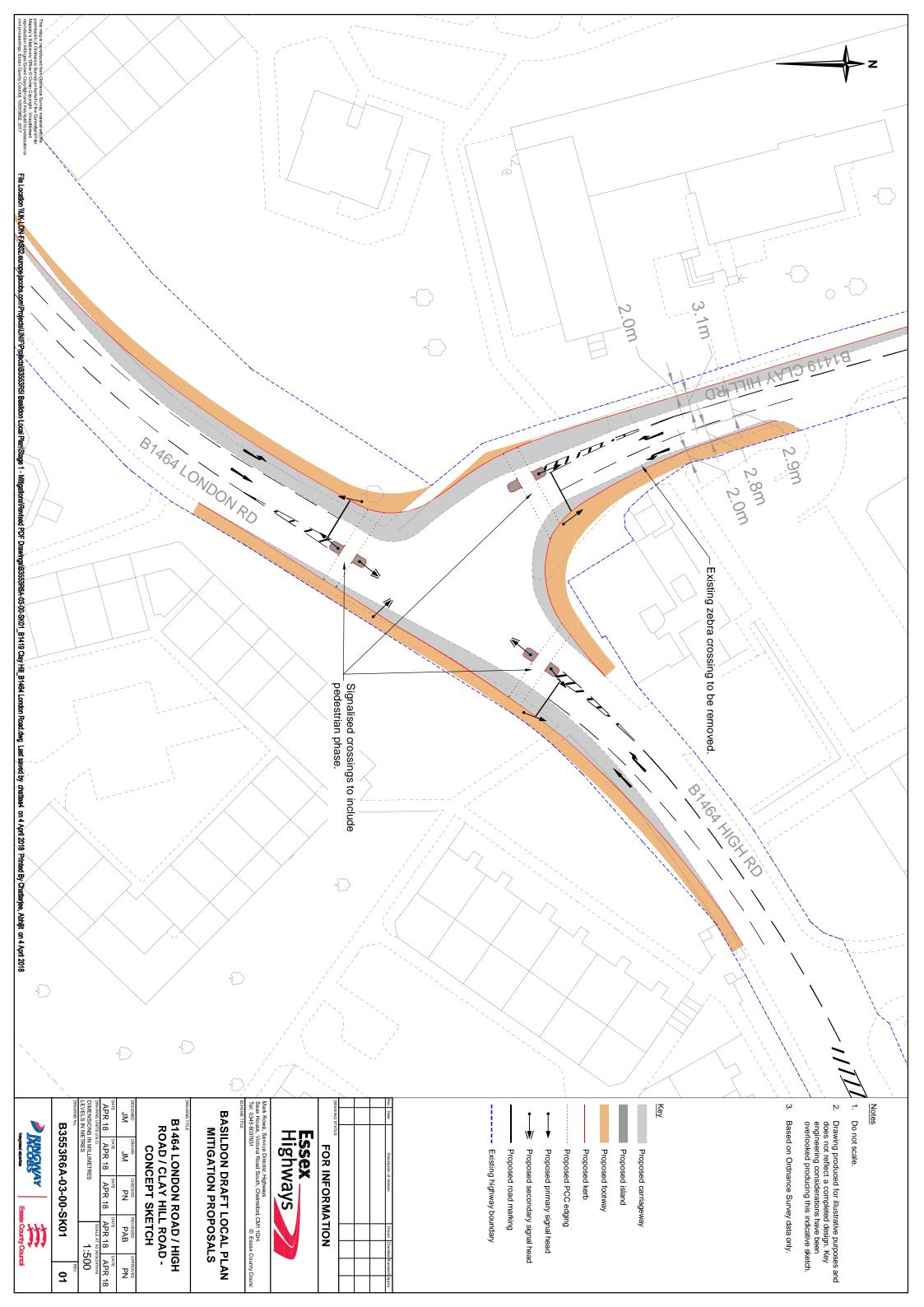


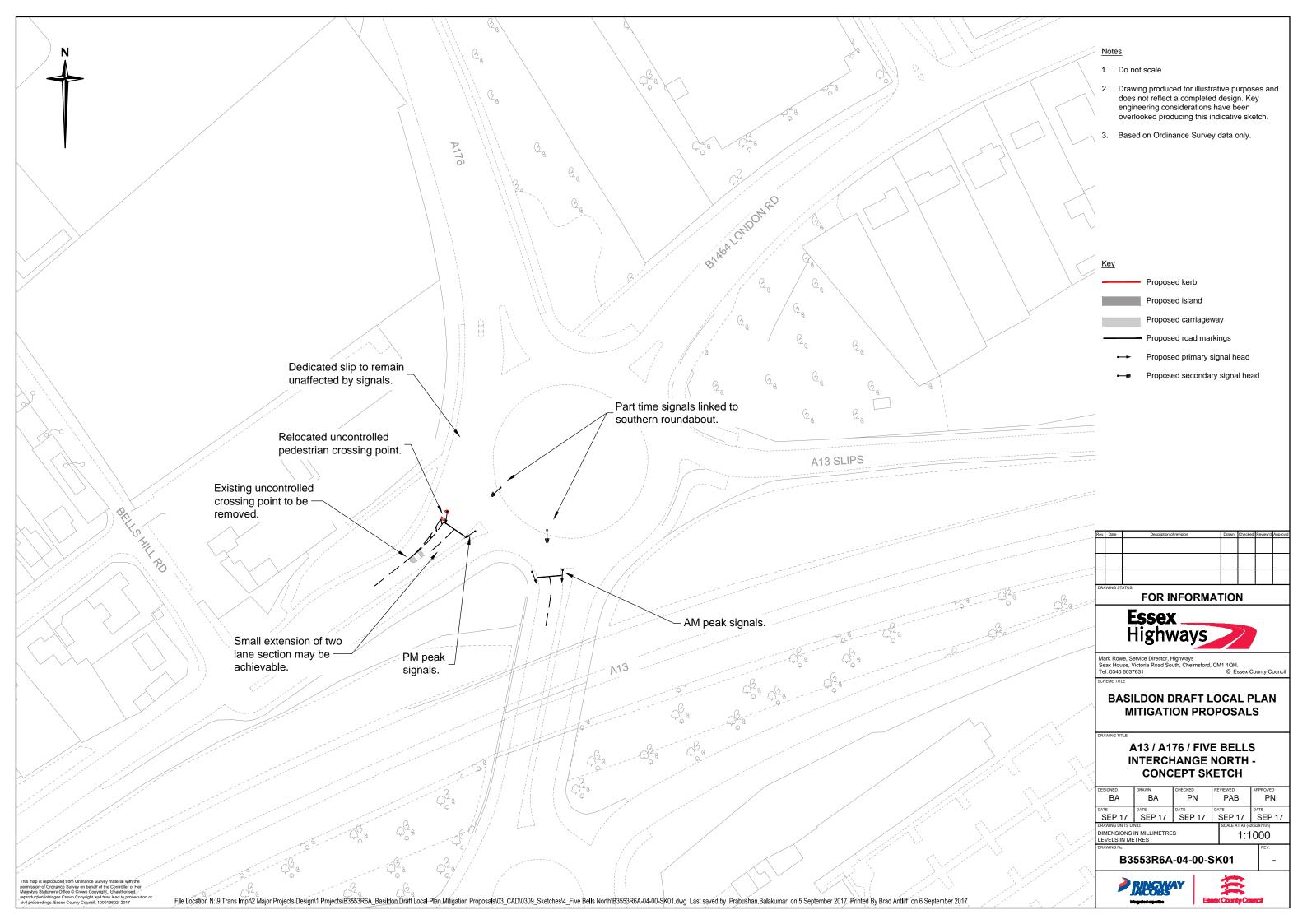


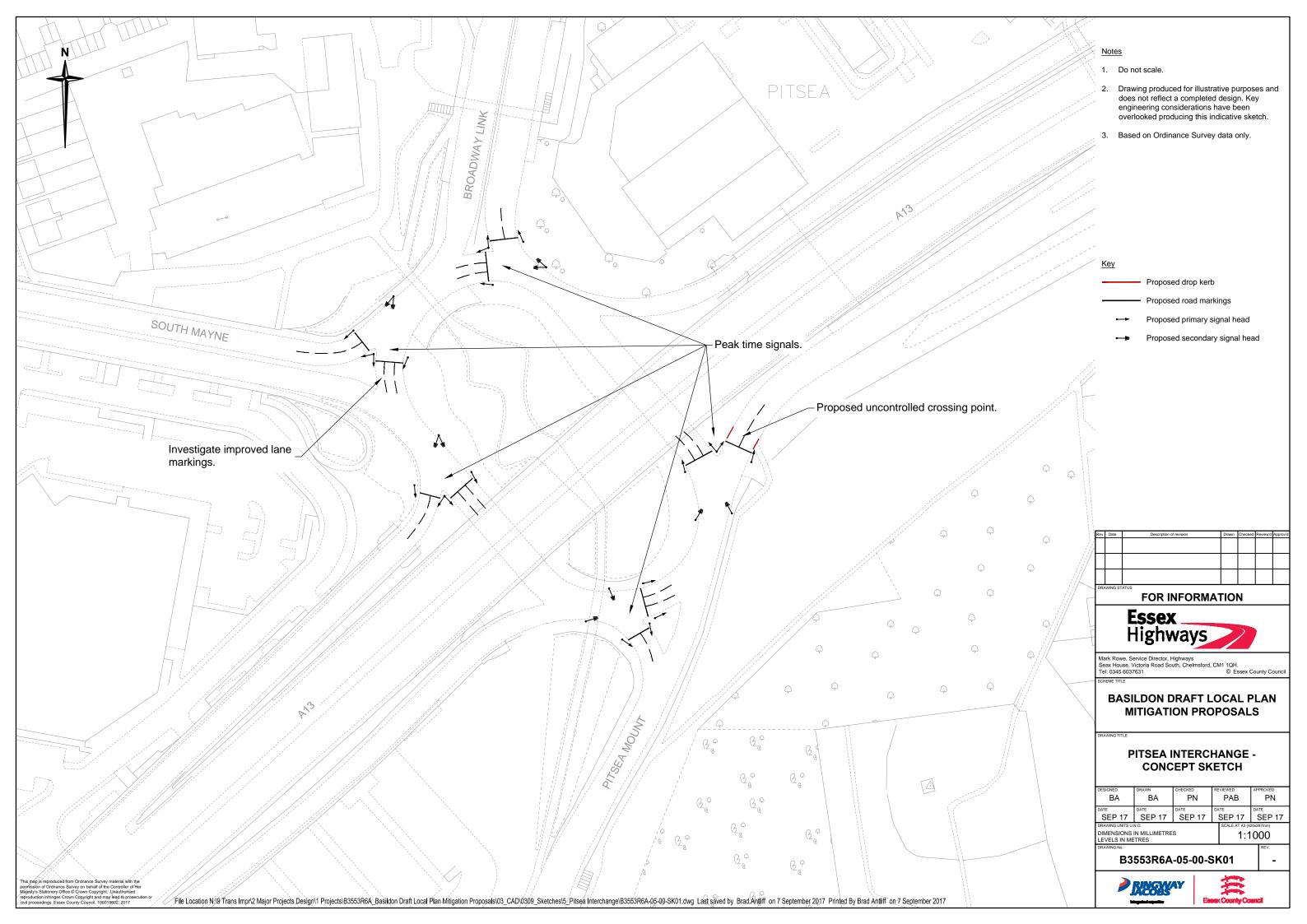
# Appendix F

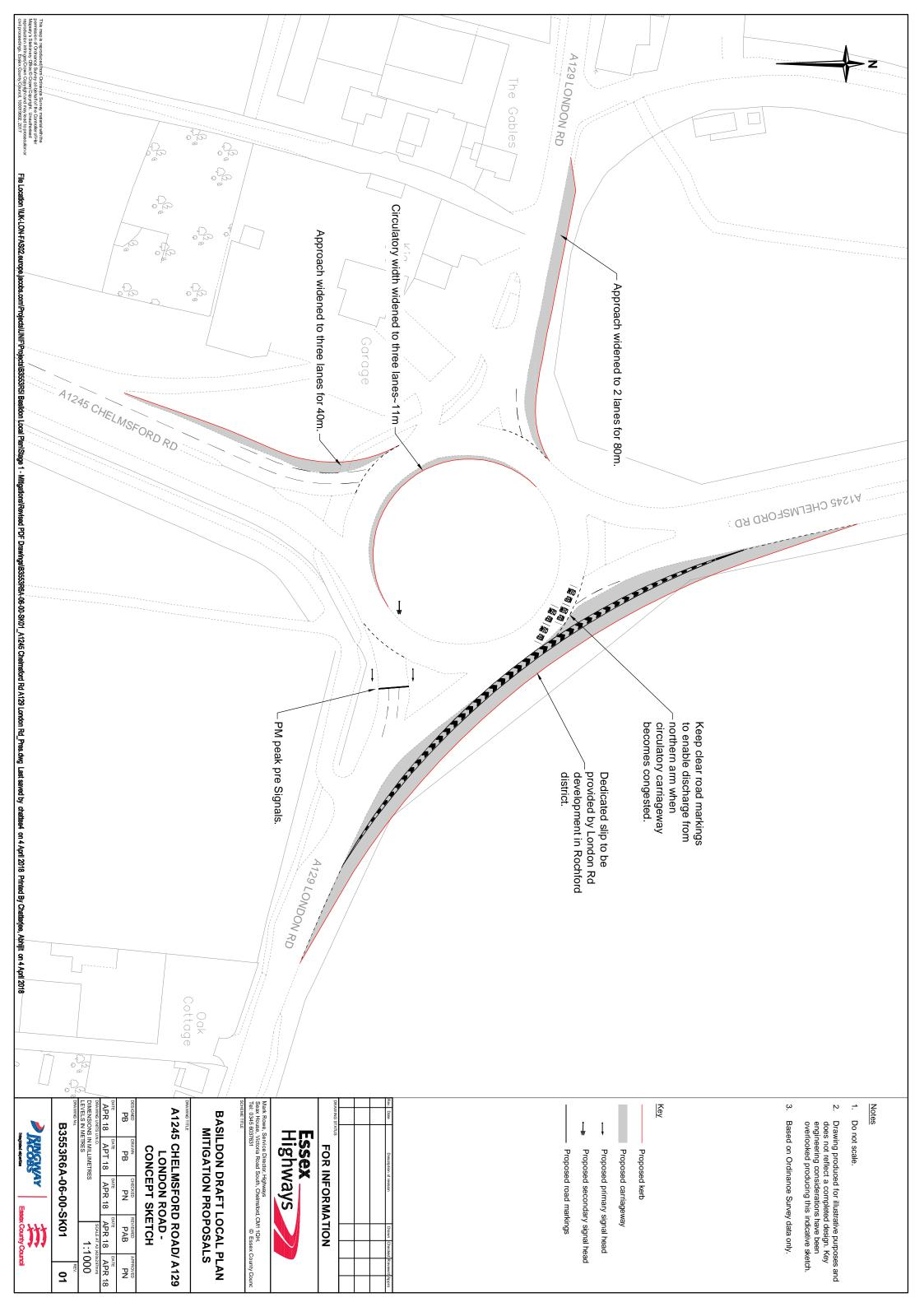
# **Mitigation Concept Layouts**

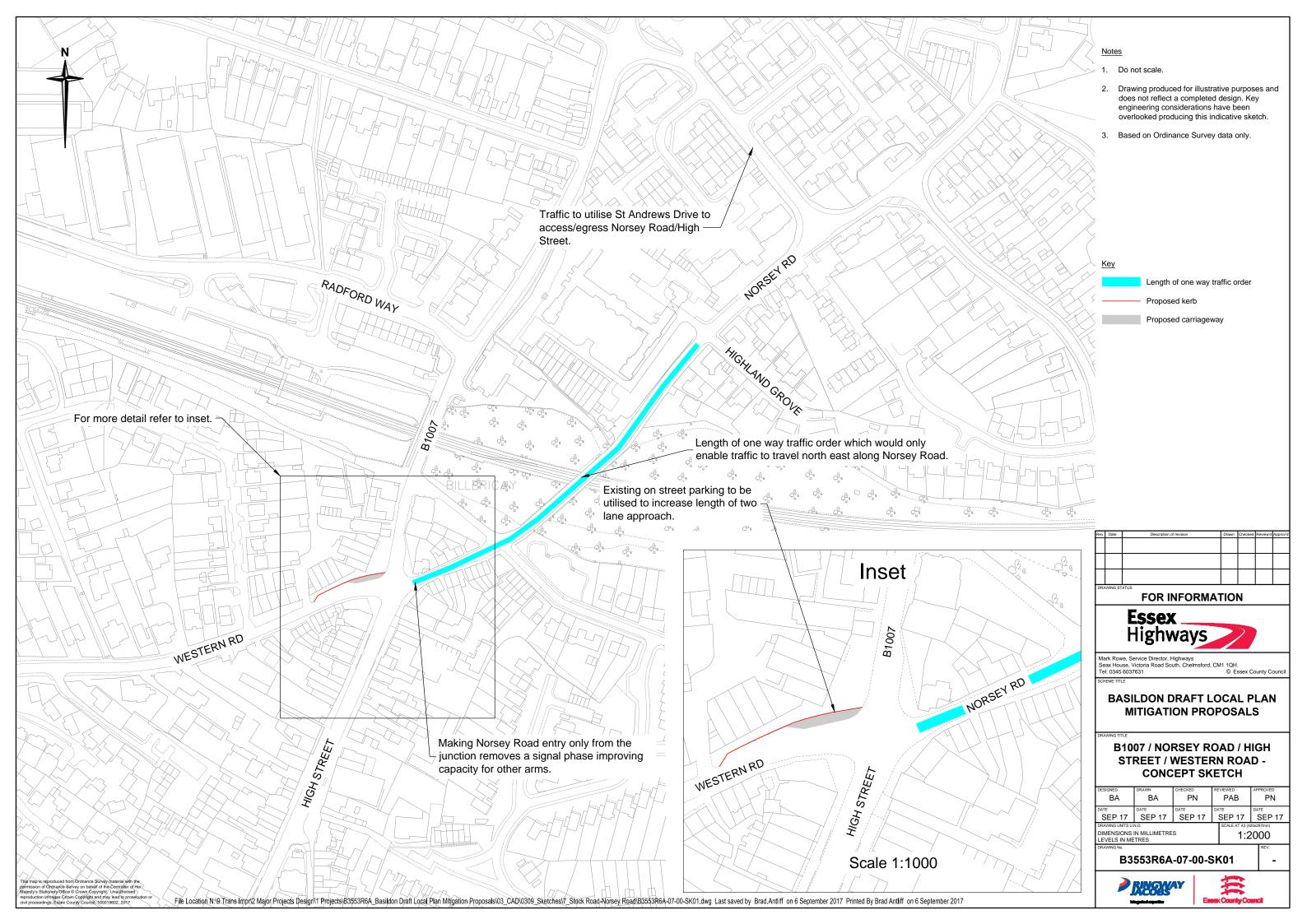


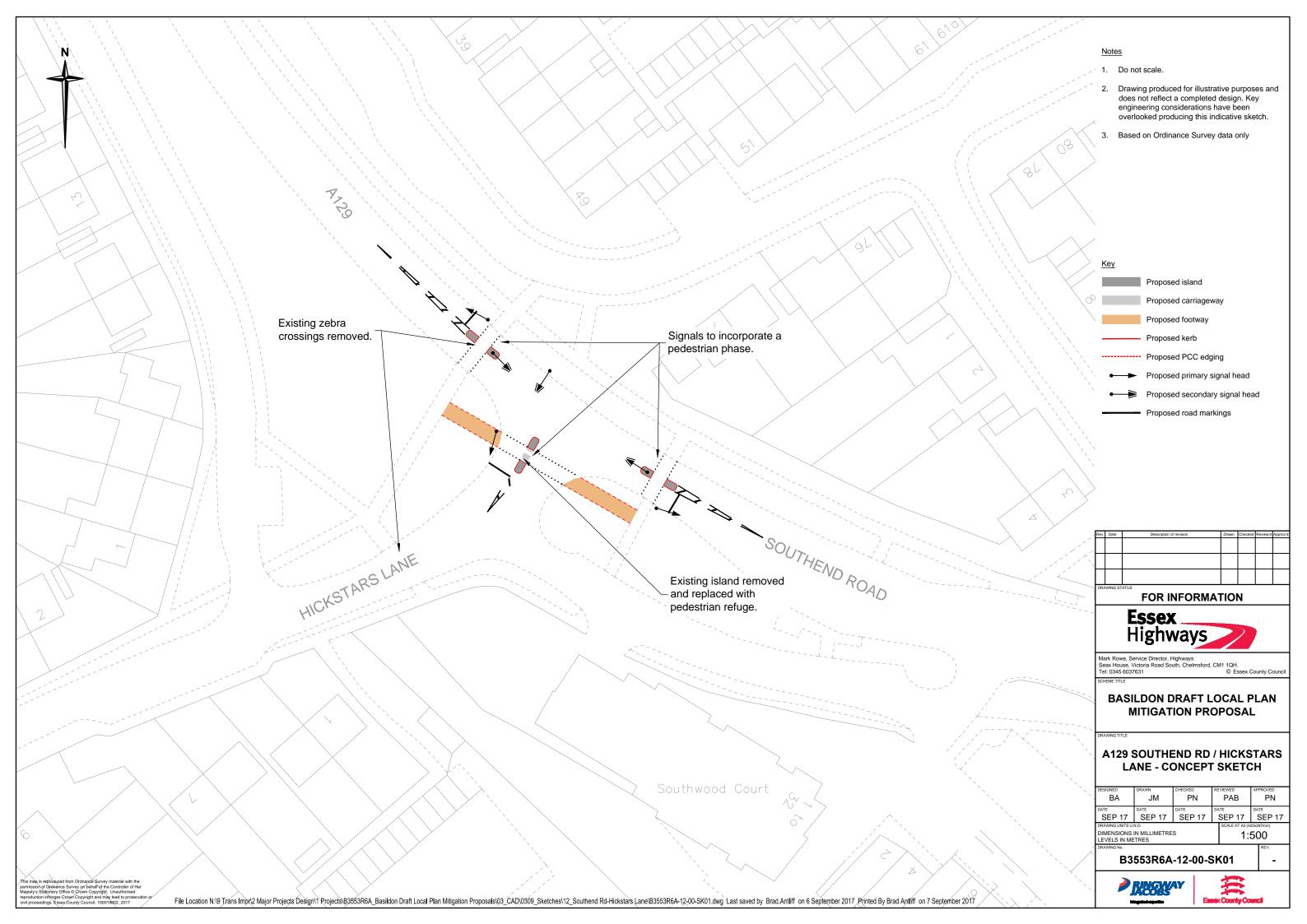


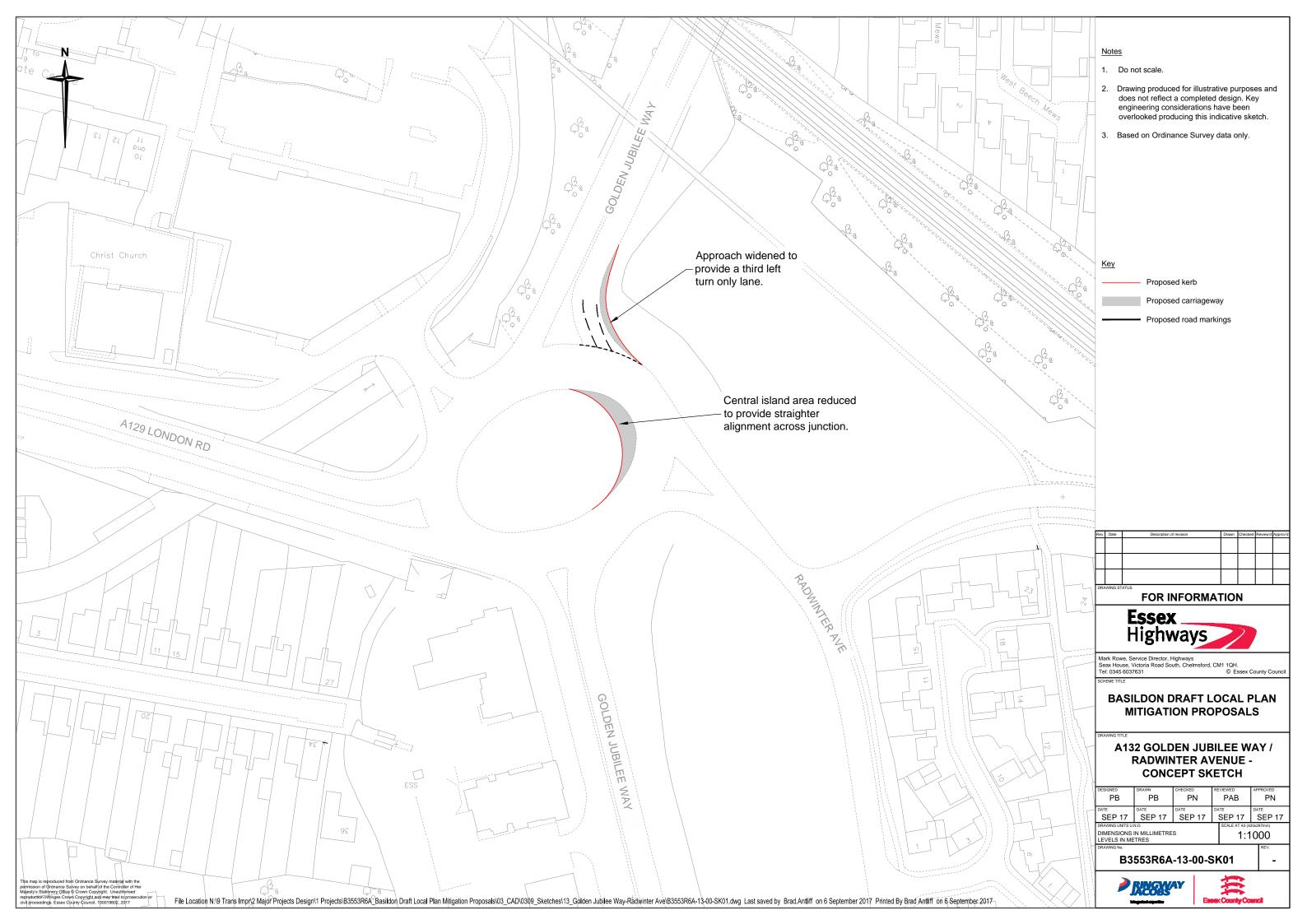


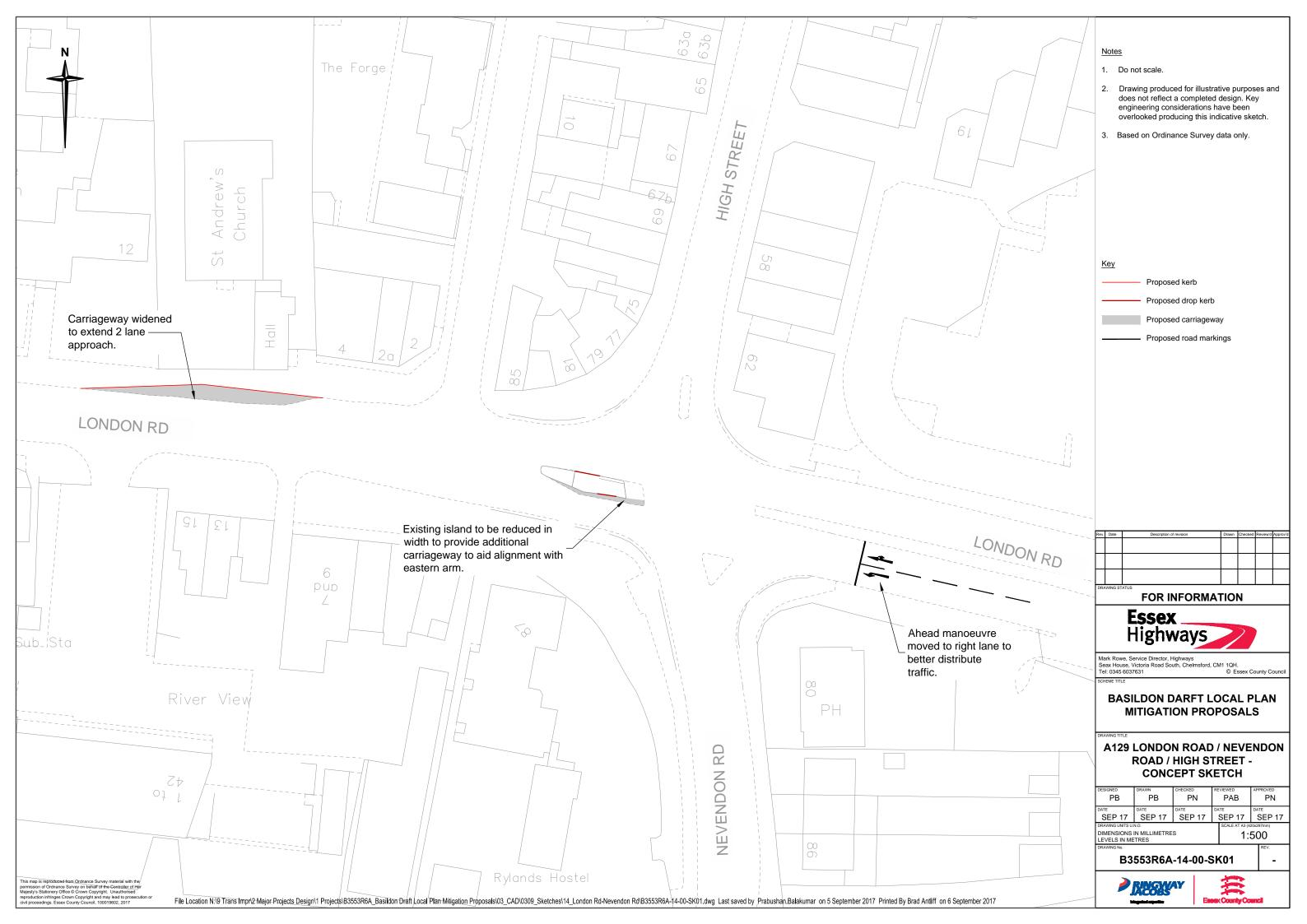










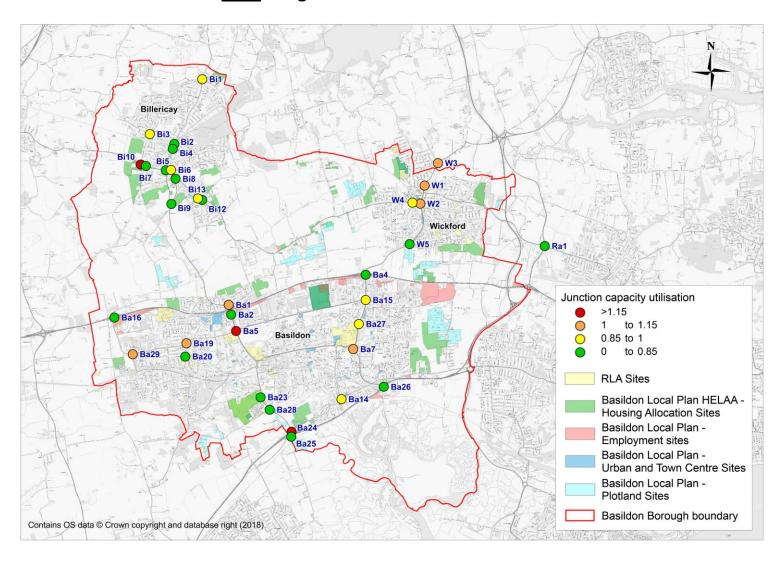






# Appendix G Junction Assessment Plots (With Mitigation)

## 2034 AM – Final Growth With Mitigation Junction Assessment Plot



## 2034 PM – Final Growth With Mitigation Junction Assessment Plot

