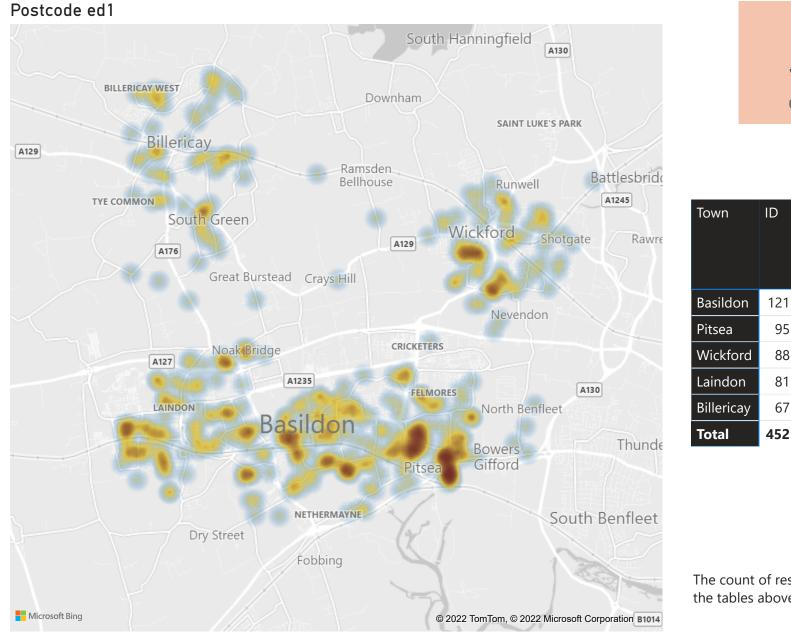
2022 Public Spaces Protection Order Consultation

Final results (unweighted)

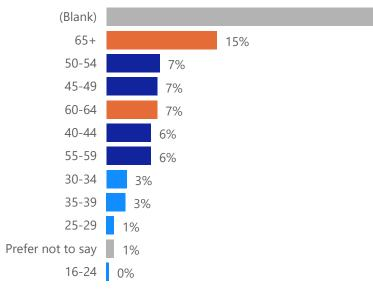


564 Count of ID			Pitsea South E Nethermayne Laindon Park St Martin's
	%GT ID	% borough pop. aged	Fryerns Burstead
		16 and	Vange
	~	over	Billericay East
1	27%	26%	Lee Chapel No
5	21%	14%	Wickford Nort
3	19%	22%	Wickford Park
1	18%	20%	Langdon Hills
7	15%	19%	Pitsea North V
2	100%	100%	Wickford Cast
			Crouch

Ward eds	ID	%GT ID ▼	% Borough pop 16 and over
Pitsea South East	71	16%	7%
Nethermayne	34	8%	7%
Laindon Park	30	7%	7%
St Martin's	30	7%	5%
Fryerns	29	6%	8%
Burstead	28	6%	6%
Vange	28	6%	5%
Billericay East	27	6%	7%
Lee Chapel North	27	6%	7%
Wickford North	25	6%	7%
Wickford Park	25	6%	5%
Langdon Hills	24	5%	5%
Pitsea North West	24	5%	7%
Wickford Castledon	21	5%	4%
Crouch	17	4%	5%
Billericay West	12	3%	7%
Total	452	100%	100%

The count of respondents (20%) who have not filled in the postcode location have been removed from the tables above.





%GT Count of ID by Are you responding as:

	A local resident	91.8%
	You work in the borough	2.5%
	Local Councillor	1.8%
	Business Owner/Manager	1.1%
5	Visitor	0.9%
2	Landowner	0.7%
	Representative or community group	0.5%
	Basildon Council employee	0.2%
	Great Burstead & South Green Villag	0.2%
	On behalf of the Police, Fire & Crime	0.2%
	Resident and work in the borough	0.2%
		%GT Count of ID

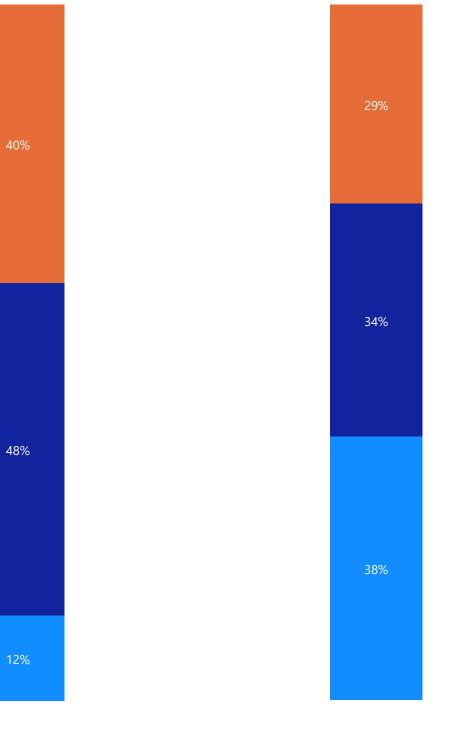
%GT Count of ID by Age profile (counts of respondents who did Total pop by Age profile across the borough not fill this in have been removed) (aged 16 and over)

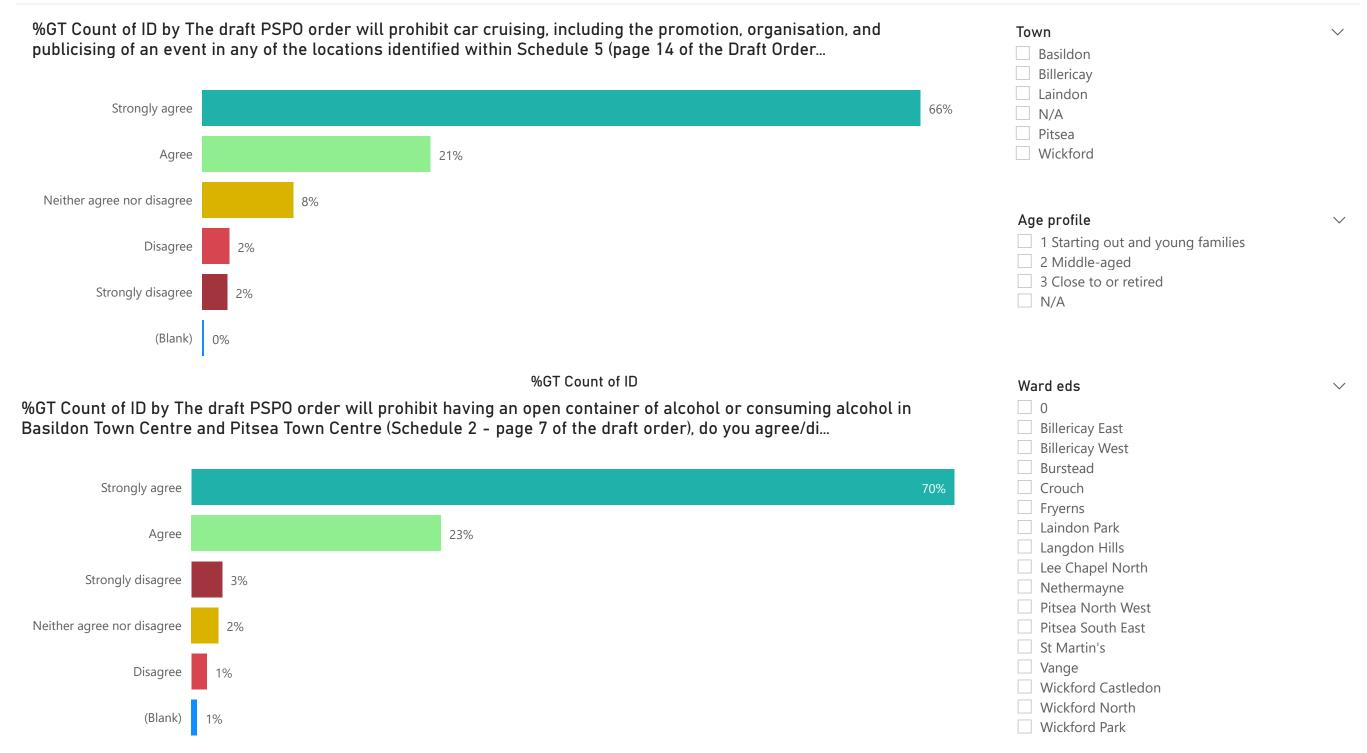
Age profile

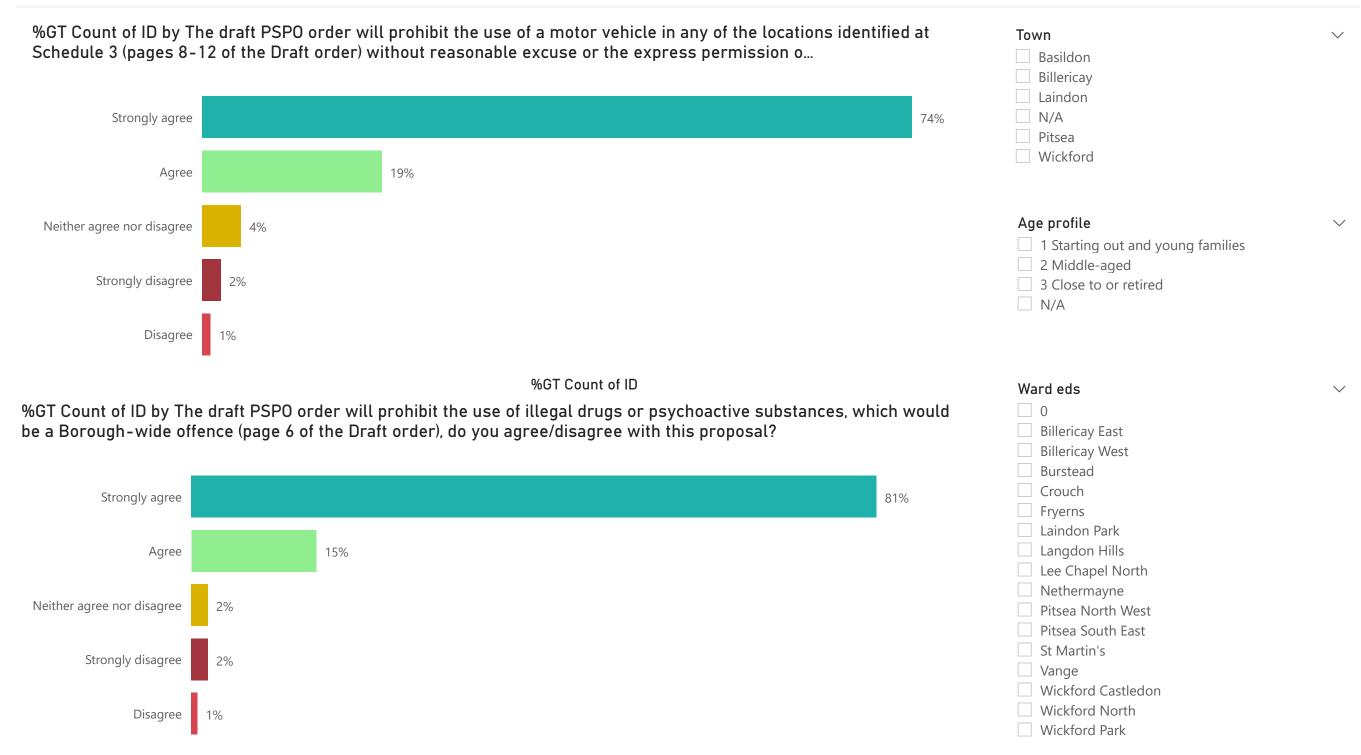
43%

• 1 Starting out and ...

- 2 Middle-aged
- 3 Close to or retired



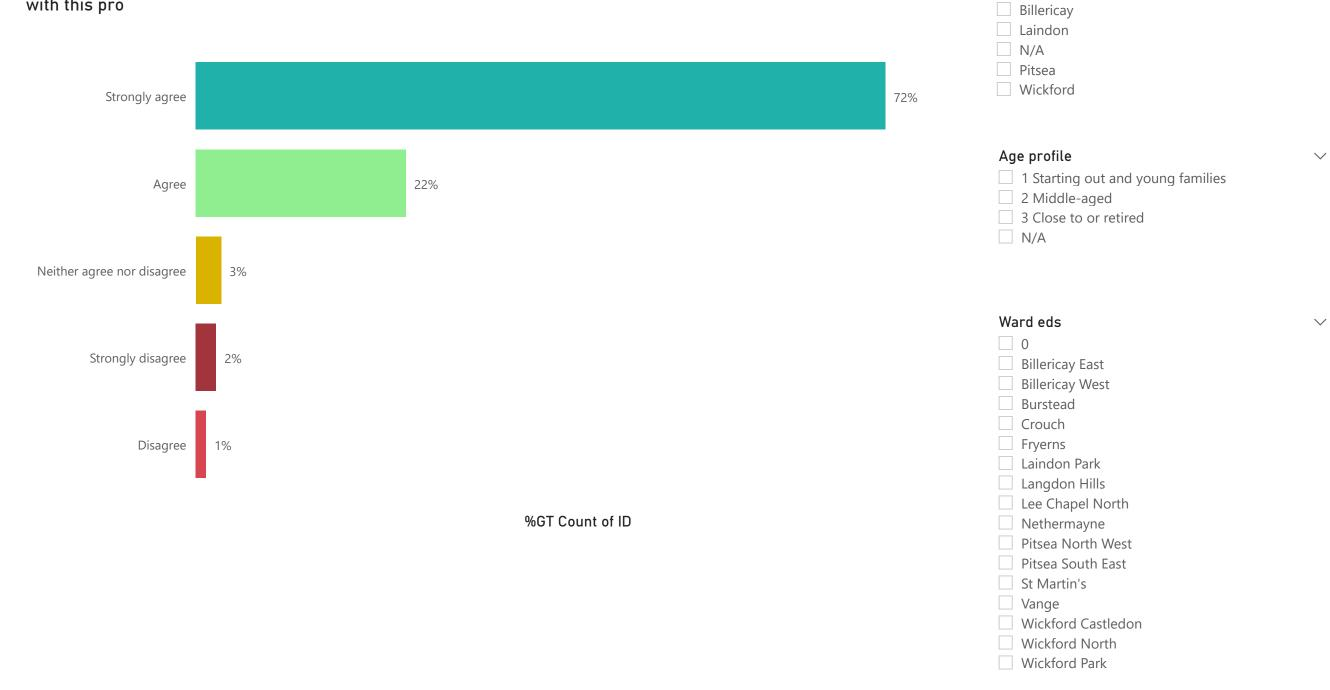






%GT Count of ID

Failing to surrender a container of alcohol, and failure to comply with a direction not to consume alcohol when asked to do so by an authorised person, would be a Borough-wide offence as part of the proposed order. Do you agree/disagree with this pro

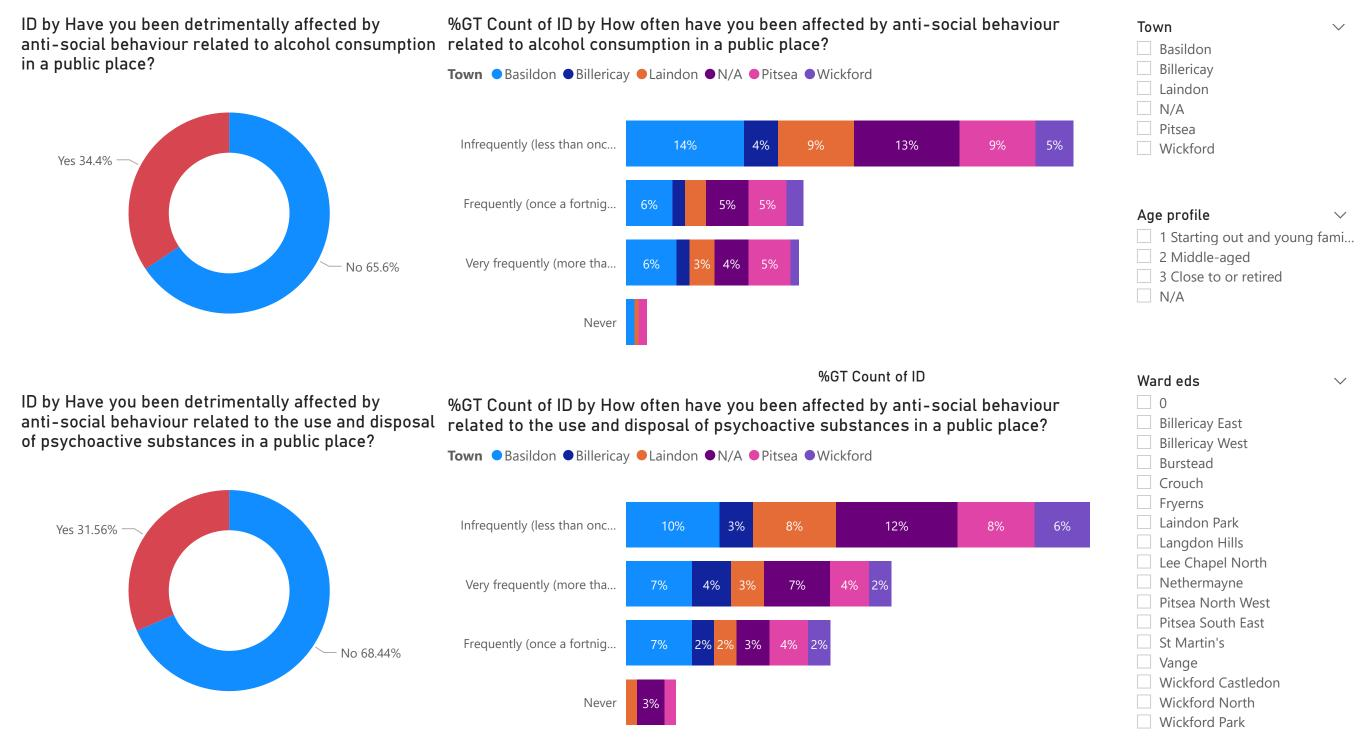


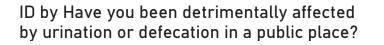
Town

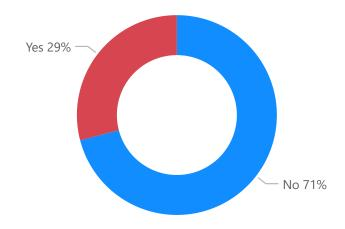
Basildon

Count of ID by Please provide any additional information/comments regarding the proposed Draft PSPO Order:

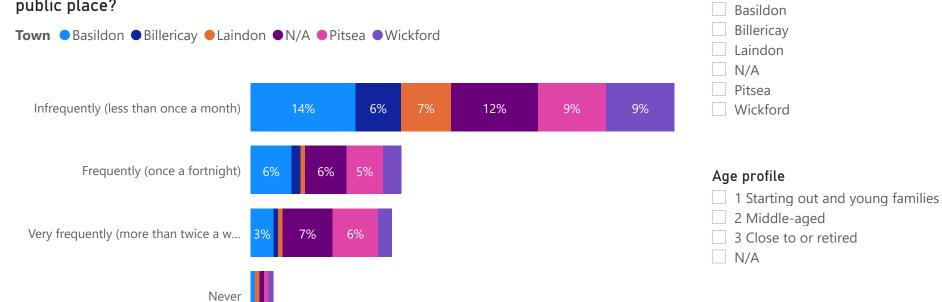
person offenders ing dangerous great work meets strongly something school take communitv cause know lives facilities open, Please back ro using ord toilets safe within increase done new road Way, proposal kids a lo o o o o activity keep entorcement incidents havingsuppor Motor nome presence causing oud man\ B activities cannabis laws enforce ASB driving action enough nothing children under whilst street idea ewant Ca ponytim things engines need se those long already frequently flats both pace nigh 1 scooters improve down left vehicles powers borough reas^w consideration years IllegaIII а leave affects trap parks stop seeD nking speed excessive existing mes even before personally seems far safer • others really '**eel**issues centres prevent Ially Fully seen majori use late away made problems music streets pro dealing roads given further places TAKING law making Retail needed Although residential meetina same welcome



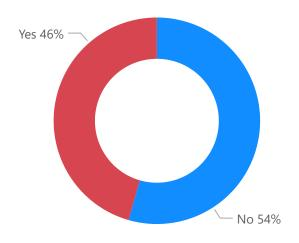




%GT Count of ID by How often have you been affected by urination or defecation in a public place?

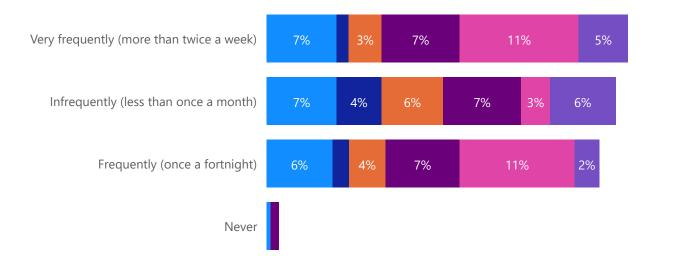


ID by Have you been detrimentally affected by anti-social behaviour related to the use of a motor vehicle in a public place?



%GT Count of ID by How often have you been affected by anti-social behaviour related to the use of a motor vehicle in a public place?





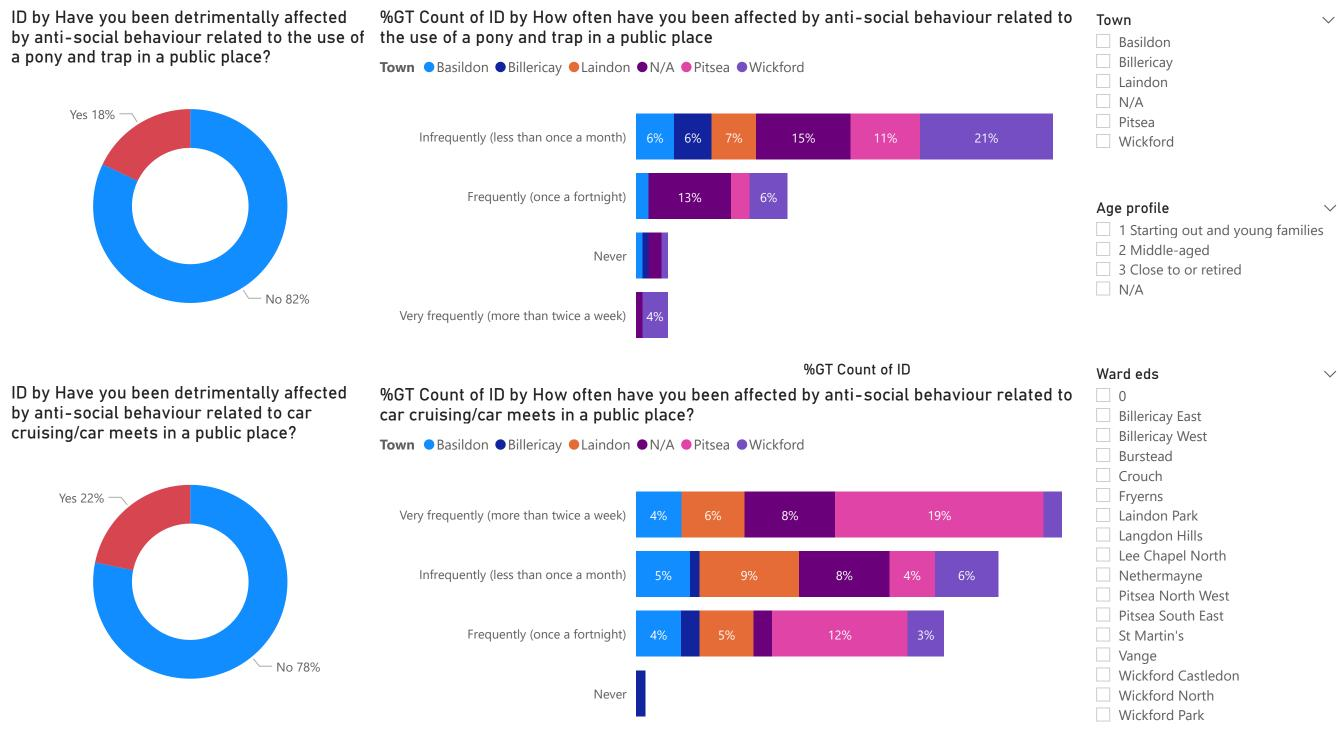
Ward eds 0 Billericay East Billericay West Burstead Crouch Fryerns Laindon Park Langdon Hills Lee Chapel North Nethermayne Pitsea North West Pitsea South East St Martin's Vange Wickford Castledon Wickford North Wickford Park

Town

 \sim

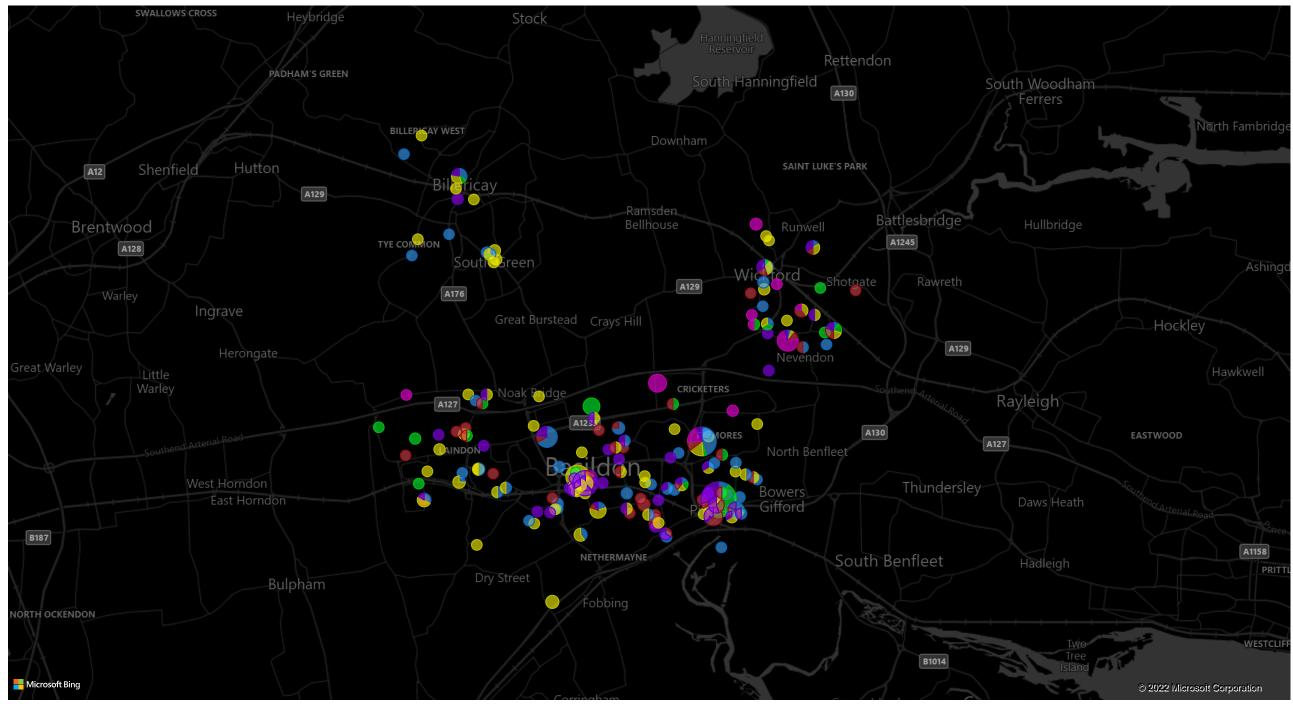
 \sim

 \sim



All postcodes and Offence type (the question asked respondents to identify locations)

Offence type witnessed • alcohol • car cruising • drugs • motor vehicles • pony and trap • urination/defecation



All postcodes and Offence type (the question asked respondents to identify locations)

A176 A128 Noak B VIEW Dunton A127 Wayletts Southend Arterial Road A127 WHITMORE WAY Southfields Business WHITMORE WAY CRAYLANI LAINDON B148 POUND LANE ROFT CHAL Bowers B1036 MISTL Gifford LEE CHAPE ARDFIELD JOTMANS NORTH PITSEA SOUTHEAST ENE LANGDON HILLS WESTLEY GREEN GLENMERE B1007 South A13 en Lane Bulpham A130 B1420 A128 Fobbing B188 Microsoft Bing © 2022 Microsoft Corporation

Offence type witnessed • alcohol • car cruising • drugs • motor vehicles • pony and trap • urination/defecation